\$1,696,376.00 ORIGINAL BID OFSPEEDWAY SAND & GRAVEL, INC.
2022
PROPOSAL, CONTRACT, BOND AND SPECIFICATIONS
FOR
ANNUAL CONSTRUCTION & RECONSTRUCTION OF CONCRETE SIDEWALK & INCIDENTAL CONCRETE CURB & GUTTER WORK ORDERED (DISTRICT 5) BY THE COMMON COUNCIL
CONTRACT NO. 8632
MUNIS NO. 13270
IN
MADISON, DANE COUNTY, WISCONSIN
AWARDED BY THE COMMON COUNCIL MADISON, WISCONSIN ON_ <u>MARCH 29, 2022</u>
CITY ENGINEERING DIVISION 1600 EMIL STREET MADISON, WISCONSIN 53713
https://bidexpress.com/login

ANNUAL CONSTRUCTION & RECONSTRUCTION OF CONCRETE SIDEWALK & INCIDENTAL CONCRETE CURB & GUTTER WORK ORDERED (DISTRICT 5) BY THE COMMON COUNCIL CONTRACT NO. 8632

INDEX

SECTION A: ADVERTISEMENT FOR BIDS AND INSTRUCTIONS TO BIDDERS	A-1
SECTION B: PROPOSAL SECTION	B-1
SECTION C: SMALL BUSINESS ENTERPRISE	C-1
SECTION D: SPECIAL PROVISIONS	D-1
SECTION E: BIDDER'S ACKNOWLEDGEMENT	E-1
SECTION F: BEST VALUE CONTRACTING	F-1
SECTION G: BID BOND	G-1
SECTION H: AGREEMENT	H-1
SECTION I: PAYMENT AND PERFORMANCE BOND	I-1

This Proposal, and Agreement have been prepared by:

CITY ENGINEERING DIVISION CITY OF MADISON MADISON, DANE COUNTY, WISCONSIN

Christy Bachmann for: Robert F, Phillips, P.E., City Engineer

RFP: wmc

SECTION A: ADVERTISEMENT FOR BIDS AND INSTRUCTIONS TO BIDDERS

REQUEST FOR BID FOR PUBLIC WORKS CONSTRUCTION CITY OF MADISON, WISCONSIN

A BEST VALUE CONTRACTING MUNICIPALITY

PROJECT NAME:	ANNUAL CONSTRUCTION & RECONSTRUCTION OF CONCRETE SIDEWALK & INCIDENTAL CONCRETE CURB & GUTTER WORK ORDERED (DISTRICT 5) BY THE COMMON COUNCIL
CONTRACT NO.:	8632
SBE GOAL	3%
BID BOND	5%
SBE PRE BID MEETING	See Pre Bid Meeting info below
PREQUALIFICATION APPLICATION DUE (2:00 P.M.)	February 24, 2022
BID SUBMISSION (2:00 P.M.)	March 3, 2022
BID OPEN (2:30 P.M.)	March 3, 2022
PUBLISHED IN WSJ	February 17 & 24, 2022

<u>SBE PRE BID MEETING</u>: Small Business Enterprise Pre-Bid Meetings are not being held in person at this time. Contractors can schedule one-on-one phone calls with Juan Pablo Torres Meza in Affirmative Action to count towards good faith efforts. Juan Pablo can be reached at (608) 261-9162 or by email, <u>itorresmeza@cityofmdison.com</u>.

<u>PREQUALIFICATION</u> <u>APPLICATION</u>: Forms are available on our website, <u>www.cityofmadison.com/engineering/developers-contractors/contractors/how-to-get-prequalified</u>. If not currently prequalified in the categories listed in Section A, an amendment to your Prequalification will need to be submitted prior to the same due date. Postmark is not applicable.

BIDS TO BE SUBMITTED: by hand to 1600 EMIL ST., MADISON, WI 53713 or online at www.bidexpress.com.

THE BID OPENING is at 1600 EMIL ST., MADISON, WI 53713.

Bids may be submitted on line through Bid Express or in person at 1600 Emil St. The bids will be posted on line after the bid opening. If you have any questions, please call Alane Boutelle at (608) 267-1197, or John Fahrney at (608) 266-9091.

STANDARD SPECIFICATIONS

The City of Madison's Standard Specifications for Public Works Construction - 2022 Edition, as supplemented and amended from time to time, forms a part of these contract documents as if attached hereto.

These standard specifications are available on the City of Madison Public Works website, www.cityofmadison.com/engineering/developers-contractors/standard-specifications.

The Contractor shall review these Specifications prior to preparation of proposals for the work to be done under this contract, with specific attention to Article 102, "BIDDING REQUIREMENTS AND CONDITIONS" and Article 103, "AWARD AND EXECUTION OF THE CONTRACT." For the convenience of the bidder, below are highlights of three subsections of the specifications.

SECTION 102.1: PRE-QUALIFICATION OF BIDDERS

In accordance with Wisconsin State Statutes 66.0901 (2) and (3), all bidders must submit to the Board of Public Works proof of responsibility on forms furnished by the City. The City requires that all bidders be qualified on a biennial basis.

Bidders must present satisfactory evidence that they have been regularly engaged in the type of work specified herein and they are fully prepared with necessary capital, materials, machinery and supervisory personnel to conduct the work to be contracted for to the satisfaction of the City. All bidders must be prequalified by the Board of Public Works for the type of construction on which they are bidding prior to the opening of the bid.

In accordance with Section 39.02(9)(a)I. of the General Ordinances, all bidders shall submit in writing to the Affirmative Action Division Manager of the City of Madison, a Certificate of Compliance or an Affirmative Action Plan at the same time or prior to the submission of the proof of responsibility forms.

The bidder shall be disqualified if the bidder fails to or refuses to, prior to opening of the bid, submit a Certificate of compliance, Affirmative Action Plan or Affirmative Action Data Update, as applicable, as defined by Section 39.02 of the General Ordinances (entitled Affirmative Action) and as required by Section 102.11 of the Standard Specifications.

SECTION 102.4 PROPOSAL

No bid will be accepted that does not contain an adequate or reasonable price for each and every item named in the Schedule of Unit Prices.

A lump sum bid for the work in accordance with the plans and specifications is required. The lump sum bid must be the same as the total amounts bid for the various items and it shall be inserted in the space provided.

All papers bound with or attached to the proposal form are considered a part thereof and must not be detached or altered when the proposal is submitted. The plans, specifications and other documents designated in the proposal form will be considered a part of the proposal whether attached or not.

A proposal submitted by an individual shall be signed by the bidder or by a duly authorized agent. A proposal submitted by a partnership shall be signed by a member/partner or by a duly authorized agent thereof. A proposal submitted by a corporation shall be signed by an authorized officer or duly authorized registered agent of such corporation, and the proposal shall show the name of the State under the laws of which such corporation was chartered. The required signatures shall in all cases appear in the space provided thereof on the proposal.

Each proposal shall be placed, together with the proposal guaranty, in a sealed envelope, so marked as to indicate name of project, the contract number or option to which it applies, and the name and address of the Contractor or submitted electronically through Bid Express (<u>www.bidexpress.com</u>). Proposals will be accepted at the location, the time and the date designated in the advertisement. Proposals received after the time and date designated will be returned to the bidder unopened.

SECTION 102.5: BID DEPOSIT (PROPOSAL GUARANTY)

All bids, sealed or electronic, must be accompanied with a Bid Bond (City of Madison form) equal to at least 5% of the bid or a Certificate of Annual/Biennial Bid Bond or certified check, payable to the City Treasurer. Bid deposit of the successful bidders shall be returned within forty-eight (48) hours following execution of the contract and bond as required.

MINOR DISCREPENCIES

Bidder is responsible for submitting all forms necessary for the City to determine compliance with State and City bidding requirements. Nothwithstanding any language to the contrary contained herein, the City

may exercise its discretion to allow bidders to correct or supplement submissions after bid opening, if the minor discrepancy, bid irregularity or omission is insignificant and not one related to price, quality, quantity, time of completion or performance of the contract.

Bidders for this Contract(s) must be Pre-Qualified for at least one of the following type(s) of construction denoted by an \boxtimes

:

Buil	ding	g Demolition			
101	Π	Asbestos Removal	110		Building Demolition
120		House Mover		_	3
	—				
Stre	et,	Utility and Site Construction			
201		Asphalt Paving	265	Π	Retaining Walls, Precast Modular Units
205	_	Blasting			Retaining Walls, Reinforced Concrete
210		Boring/Pipe Jacking			Sanitary, Storm Sewer and Water Main
215		Concrete Paving	210	ш	
			070		Construction
220		Con. Sidewalk/Curb & Gutter/Misc. Flat Work		_	Sawcutting
221		Concrete Bases and Other Concrete Work	280		
222		Concrete Removal	285		
225		Dredging	290		Sewer Pipe Bursting
230		Fencing	295		Soil Borings
235		Fiber Optic Cable/Conduit Installation	300		Soil Nailing
240	Π	Grading and Earthwork			Storm & Sanitary Sewer Laterals & Water Svc.
241	Π	Horizontal Saw Cutting of Sidewalk			Street Construction
242		Hydro Excavating		=	Street Lighting
243		Infrared Seamless Patching			Tennis Court Resurfacing
		Landscaping, Maintenance			
245					Traffic Signals
246		Ecological Restoration			Traffic Signing & Marking
250		Landscaping, Site and Street			Tree pruning/removal
251	Ш	Parking Ramp Maintenance			Tree, pesticide treatment of
252		Pavement Marking	335		Trucking
255		Pavement Sealcoating and Crack Sealing	340		Utility Transmission Lines including Natural Gas,
260		Petroleum Above/Below Ground Storage			Electrical & Communications
		Tank Removal/Installation	399	П	Other
262		Playground Installer	000	h1	0000
202		r layground installer			
Brid	ae	Construction			
		Bridge Construction and/or Repair			
501		bridge Construction and/or Repair			
Build	ding	Construction			
401			127	m	Metals
401	L	Floor Covering (including carpet, ceramic tile installation,			
400	_	rubber, VCT			Painting and Wallcovering
402	Ц	Building Automation Systems		-	Plumbing
403		Concrete	450		
404		Doors and Windows	455		Pump Systems
405		Electrical - Power, Lighting & Communications	460		Roofing and Moisture Protection
410		Elevator - Lifts	464		Tower Crane Operator
412	Π	Fire Suppression	461		
413		Furnishings - Furniture and Window Treatments			Soil/Groundwater Remediation
415		General Building Construction, Equal or Less than \$250,000			Warning Sirens
420					Water Supply Elevated Tanks
	H	General Building Construction, \$250,000 to \$1,500,000			
425		General Building Construction, Over \$1,500,000	475		
428		Glass and/or Glazing	480	Ш	Wood, Plastics & Composites - Structural &
429		Hazardous Material Removal		_	Architectural
430		Heating, Ventilating and Air Conditioning (HVAC)	499	\Box	Other
433		Insulation - Thermal			
435					
		Masonry/Tuck pointing			
Stat		Masonry/Tuck pointing			
	e o	Masonry/Tuck pointing f Wisconsin Certifications	and cl	200	r to inhahited huildings for quarries, open nits and
<u>Stat</u> 1	e o	Masonry/Tuck pointing <u>f Wisconsin Certifications</u> Class 5 Blaster - Blasting Operations and Activities 2500 feet a	and cl	ose	r to inhabited buildings for quarries, open pits and
1		Masonry/Tuck pointing <u>f Wisconsin Certifications</u> Class 5 Blaster - Blasting Operations and Activities 2500 feet a road cuts.			
		Masonry/Tuck pointing <u>f Wisconsin Certifications</u> Class 5 Blaster - Blasting Operations and Activities 2500 feet a road cuts. Class 6 Blaster - Blasting Operations and Activities 2500 feet a	and cl	ose	r to inhabited buildings for trenches, site
1 2		Masonry/Tuck pointing <u>f Wisconsin Certifications</u> Class 5 Blaster - Blasting Operations and Activities 2500 feet a road cuts. Class 6 Blaster - Blasting Operations and Activities 2500 feet a excavations, basements, underwater demolition, underground	and clo excav	ose vatio	r to inhabited buildings for trenches, site ons, or structures 15 feet or less in height.
1		Masonry/Tuck pointing <u>f Wisconsin Certifications</u> Class 5 Blaster - Blasting Operations and Activities 2500 feet a road cuts. Class 6 Blaster - Blasting Operations and Activities 2500 feet a excavations, basements, underwater demolition, underground Class 7 Blaster - Blasting Operations and Activities for structure	and clo excav es gre	ose vatio eate	r to inhabited buildings for trenches, site ons, or structures 15 feet or less in height.
1 2		Masonry/Tuck pointing <u>f Wisconsin Certifications</u> Class 5 Blaster - Blasting Operations and Activities 2500 feet a road cuts. Class 6 Blaster - Blasting Operations and Activities 2500 feet a excavations, basements, underwater demolition, underground Class 7 Blaster - Blasting Operations and Activities for structur the objects or purposes listed as "Class 5 Blaster or Class 6 B	and clo excav es gro laster	ose vatio eate	r to inhabited buildings for trenches, site ons, or structures 15 feet or less in height. er than 15 ' in height, bridges, towers, and any of
1 2		Masonry/Tuck pointing <u>f Wisconsin Certifications</u> Class 5 Blaster - Blasting Operations and Activities 2500 feet a road cuts. Class 6 Blaster - Blasting Operations and Activities 2500 feet a excavations, basements, underwater demolition, underground Class 7 Blaster - Blasting Operations and Activities for structur the objects or purposes listed as "Class 5 Blaster or Class 6 B Petroleum Above/Below Ground Storage Tank Removal and I	and clo excav res gro laster' nstalla	ose vatio eate '. tior	r to inhabited buildings for trenches, site ons, or structures 15 feet or less in height. er than 15 ' in height, bridges, towers, and any of n (Attach copies of State Certifications.)
1 2 3		Masonry/Tuck pointing <u>f Wisconsin Certifications</u> Class 5 Blaster - Blasting Operations and Activities 2500 feet a road cuts. Class 6 Blaster - Blasting Operations and Activities 2500 feet a excavations, basements, underwater demolition, underground Class 7 Blaster - Blasting Operations and Activities for structur the objects or purposes listed as "Class 5 Blaster or Class 6 B	and clo excav res gro laster' nstalla	ose vatio eate '. tior	r to inhabited buildings for trenches, site ons, or structures 15 feet or less in height. er than 15 ' in height, bridges, towers, and any of n (Attach copies of State Certifications.)
1 2 3 4		Masonry/Tuck pointing <u>f Wisconsin Certifications</u> Class 5 Blaster - Blasting Operations and Activities 2500 feet a road cuts. Class 6 Blaster - Blasting Operations and Activities 2500 feet a excavations, basements, underwater demolition, underground Class 7 Blaster - Blasting Operations and Activities for structur the objects or purposes listed as "Class 5 Blaster or Class 6 B Petroleum Above/Below Ground Storage Tank Removal and II Hazardous Material Removal (Contractor to be certified for asl	and cli excav res gre laster' nstalla pestos	ose vatio eate '. itior	r to inhabited buildings for trenches, site ons, or structures 15 feet or less in height. er than 15 ' in height, bridges, towers, and any of n (Attach copies of State Certifications.) d lead abatement per the Wisconsin Department
1 2 3 4		Masonry/Tuck pointing <u>f Wisconsin Certifications</u> Class 5 Blaster - Blasting Operations and Activities 2500 feet a road cuts. Class 6 Blaster - Blasting Operations and Activities 2500 feet a excavations, basements, underwater demolition, underground Class 7 Blaster - Blasting Operations and Activities for structur the objects or purposes listed as "Class 5 Blaster or Class 6 B Petroleum Above/Below Ground Storage Tank Removal and II Hazardous Material Removal (Contractor to be certified for asl of Health Services, Asbestos and Lead Section (A&LS).) See	and clo excav res gre laster' nstalla pestos the fol	ose vatio ate itior an low	r to inhabited buildings for trenches, site ons, or structures 15 feet or less in height. er than 15 ' in height, bridges, towers, and any of n (Attach copies of State Certifications.) d lead abatement per the Wisconsin Department ing link for application:
1 2 3 4		Masonry/Tuck pointing <u>f Wisconsin Certifications</u> Class 5 Blaster - Blasting Operations and Activities 2500 feet a road cuts. Class 6 Blaster - Blasting Operations and Activities 2500 feet a excavations, basements, underwater demolition, underground Class 7 Blaster - Blasting Operations and Activities for structur the objects or purposes listed as "Class 5 Blaster or Class 6 B Petroleum Above/Below Ground Storage Tank Removal and II Hazardous Material Removal (Contractor to be certified for asl of Health Services, Asbestos and Lead Section (A&LS).) See <u>www.dhs.wisconsin.gov/Asbestos/Cert</u> . State of Wisconsin Pe	and clo excav res gre laster' nstalla pestos the fol	ose vatio ate itior an low	r to inhabited buildings for trenches, site ons, or structures 15 feet or less in height. er than 15 ' in height, bridges, towers, and any of n (Attach copies of State Certifications.) d lead abatement per the Wisconsin Department ing link for application:
1 2 3 4 5		Masonry/Tuck pointing <u>f Wisconsin Certifications</u> Class 5 Blaster - Blasting Operations and Activities 2500 feet a road cuts. Class 6 Blaster - Blasting Operations and Activities 2500 feet a excavations, basements, underwater demolition, underground Class 7 Blaster - Blasting Operations and Activities for structur the objects or purposes listed as "Class 5 Blaster or Class 6 B Petroleum Above/Below Ground Storage Tank Removal and II Hazardous Material Removal (Contractor to be certified for asl of Health Services, Asbestos and Lead Section (A&LS).) See <u>www.dhs.wisconsin.gov/Asbestos/Cert</u> . State of Wisconsin Pe attached.	and clo excav res gre laster' nstalla pestos the fol rforma	ose vatio eate tior anci anci	r to inhabited buildings for trenches, site ons, or structures 15 feet or less in height. er than 15 ' in height, bridges, towers, and any of n (Attach copies of State Certifications.) d lead abatement per the Wisconsin Department ing link for application: e of Asbestos Abatement Certificate must be
1 2 3 4		Masonry/Tuck pointing <u>f Wisconsin Certifications</u> Class 5 Blaster - Blasting Operations and Activities 2500 feet a road cuts. Class 6 Blaster - Blasting Operations and Activities 2500 feet a excavations, basements, underwater demolition, underground Class 7 Blaster - Blasting Operations and Activities for structur the objects or purposes listed as "Class 5 Blaster or Class 6 B Petroleum Above/Below Ground Storage Tank Removal and II Hazardous Material Removal (Contractor to be certified for asl of Health Services, Asbestos and Lead Section (A&LS).) See <u>www.dhs.wisconsin.gov/Asbestos/Cert</u> . State of Wisconsin Pe	and clo excav res gre laster' nstalla pestos the fol rforma	ose vatio eate tior anci anci	r to inhabited buildings for trenches, site ons, or structures 15 feet or less in height. er than 15 ' in height, bridges, towers, and any of n (Attach copies of State Certifications.) d lead abatement per the Wisconsin Department ing link for application: e of Asbestos Abatement Certificate must be

- 7 Pesticide application (Certification for Commercial Applicator For Hire with the certification in the category of turf and landscape (3.0) and possess a current license issued by the DATCP)
- 8 State of Wisconsin Master Plumbers License.

8

SECTION B: PROPOSAL

Please refer to the Bid Express Website at <u>https://bidexpress.com</u> look up contract number and go to Section B: Proposal Page

You can access all City of Madison bid solicitations for FREE at www.bidexpress.com

Click on the "Register for Free" button and follow the instructions to register your company and yourself. You will be asked for a payment subscription preference, since you may wish to bid online someday. Simply choose the method to pay on a 'per bid' basis. This requires no payment until / unless you actually bid online. You can also choose the monthly subscription plan at this time. You will, however, be asked to provide payment information. Remember, you can change your preference at anytime. You will then be able to complete your free registration and have full access to the site. Your free access does not require completion of the 'Digital ID' process, so you will have instant access for viewing and downloading. To be prepared in case you ever do wish to bid online, you may wish to establish your digital ID also, since you cannot bid without a Digital ID.

If you have any problems with the free registration process, you can call the bidexpress help team, toll free at 1-888-352-2439 (option 1, option1).

SECTION C: SMALL BUSINESS ENTERPRISE

Instructions to Bidders City of Madison SBE Program Information

2 Small Business Enterprise (SBE) Program Information

2.1 Policy and Goal

5

The City of Madison reaffirms its policy of nondiscrimination in the conduct of City business by maintaining a procurement process which remains open to all who have the potential and ability to sell goods and services to the City. It is the policy of the City of Madison to allow Small Business Enterprises (SBE) maximum feasible opportunity to participate in City of Madison contracting. The bidder acknowledges that its bid has been submitted in accordance with the SBE program and is for the public's protection and welfare.

Please refer to the "ADVERTISEMENT FOR BIDS" for the goal for the utilization of SBEs on this project. SBEs may participate as subcontractors, vendors and/or suppliers, which provide a commercially useful function. The dollar value for SBE suppliers or 'materials only' vendors shall be discounted to 60% for purposes of meeting SBE goals.

A bidder which achieves or exceeds the SBE goal will be in compliance with the SBE requirements of this project. In the event that the bidder is unable to achieve the SBE goal, the bidder must demonstrate that a good faith effort to do so was made. Failure to either achieve the goal or demonstrate a good faith effort to do so will be grounds for the bidder being deemed a non-responsible contractor ineligible for award of this contract.

A bidder may count towards its attainment of the SBE goal only those expenditures to SBEs that perform a commercially useful function. For purposes of evaluating a bidder's responsiveness to the attainment of the SBE goal, the contract participation by an SBE is based on the percentage of the total base bid proposed by the Contractor. The total base bid price is inclusive of all addenda.

Work performed by an SBE firm in a particular transaction can be counted toward the goal only if it involves a commercially useful function. That is, in light of industry practices and other relevant considerations, does the SBE firm have a necessary and useful role in the transaction, of a kind for which there is a market outside the context of the SBE Program, or is the firm's role a superfluous step added in an attempt to obtain credit towards goals? If, in the judgment of the Affirmative Action Division, the SBE firm will not perform a commercially useful function in the transaction, no credit towards goals will be awarded.

The question of whether a firm is performing a commercially useful function is completely separate from the question of whether the firm is an eligible SBE. A firm is eligible if it meets the definitional criteria and ownership and control requirements, as set forth in the City of Madison's SBE Program.

If the City of Madison determines that the SBE firm is performing a commercially useful function, then the City of Madison must then decide what that function is. If the commercially useful function is that of an SBE vendor / supplier that regularly transacts business with the respective product, then the City of Madison will count 60% of the value of the product supplied toward SBE goals.

To be counted, the SBE vendor / supplier must be engaged in selling the product in question to the public. This is important in distinguishing an SBE vendor / supplier, which has a regular trade with a variety of customers, from a firm which performs supplier-like functions on an <u>ad hoc</u> basis or for only one or two contractors with whom it has a special relationship.

A supplier of bulk goods may qualify as an eligible SBE vendor / supplier if it either maintains an inventory or owns or operates distribution equipment. With respect to the distribution equipment; e.g., a fleet of trucks, the term "operates" is intended to cover a situation in which the supplier leases the equipment on a regular basis for its entire business. It is not intended to cover a situation in which the firm simply provides drivers for trucks owned or leased by another party; e.g., a prime contractor, or leases such a party's trucks on an <u>ad hoc</u> basis for a specific job.

If the commercially useful function being performed is not that of a qualified SBE vendor / supplier, but rather that of delivery of products, obtaining bonding or insurance, procurement of personnel, acting as a broker or manufacturer's representative in the procurement of supplies, facilities, or materials, etc., only the fees or commissions will apply towards the goal.

For example, a business that simply transfers title of a product from manufacturer to ultimate purchaser; e. g., a sales representative who re-invoices a steel product from the steel company to the Contractor, or a firm that puts a product into a container for delivery would not be considered a qualified SBE vendor / supplier. The Contractor would not receive credit based on a percentage of the cost of the product for working with such firms.

Concerning the use of services that help the Contractor obtain needed supplies, personnel, materials or equipment to perform a contract: only the fee received by the service provider will be counted toward the goal. For example, use of a SBE sales representative or distributor for a steel company, if performing a commercially useful function at all, would entitle the Contractor receiving the steel to count only the fee paid to the representative or distributor toward the goal. This provision would also govern fees for professional and other services obtained expressly and solely to perform work relating to a specific contract.

Concerning transportation or delivery services: if an SBE trucking company picks up a product from a manufacturer or a qualified vendor / supplier and delivers the product to the Contractor, the commercially useful function it is performing is not that of a supplier, but simply that of a transporter of goods. Unless the trucking company is itself the manufacturer or a qualified vendor / supplier in the product, credit cannot be given based on a percentage of the cost of the product. Rather, credit would be allowed for the cost of the transportation service.

The City is aware that the rule's language does not explicitly mention every kind of business that may contribute work on this project. In administering these programs, the City would, on a case-by-case basis, determine the appropriate counting formula to apply in a particular situation.

2.2 Contract Compliance

Questions concerning the SBE Program shall be directed to the Contract Compliance Officer of the City of Madison Department of Civil Rights, Affirmative Action Division, 210 Martin Luther King, Jr. Blvd., Room 523, Madison, WI 53703; telephone (608) 266-4910.

2.3 Certification of SBE by City of Madison

The Affirmative Action Division maintains a directory of SBEs which are currently certified as such by the City of Madison. Contact the Contract Compliance Officer as indicated in Section 2.2 to receive a copy of the SBE Directory or you may access the SBE Directory online at www.cityofmadison.com/civil-rights/contract-compliance/targeted-business-enterprise.

All contractors, subcontractors, vendors and suppliers seeking SBE status must complete and submit the Targeted Business Certification Application to the City of Madison Affirmative Action Division by the time and date established for receipt of bids. A copy of the Targeted Business Certification Application is available by contacting the Contract Compliance Officer at the address and telephone indicated in Section 2.2 or you may access the Targeted Business Certification Application online at www.cityofmadison.com/civil-rights/contract-compliance/targeted-business-enterpriseprograms/targeted-business-enterprise. Submittal of the Targeted Business Certification Application by the time specified does not guarantee that the applicant will be certified as a SBE eligible to be utilized towards meeting the SBE goal for this project.

2.4 Small Business Enterprise Compliance Report

2.4.1 Good Faith Efforts

Bidders shall take all necessary affirmative steps to assure that SBEs are utilized when possible and that the established SBE goal for this project is achieved. A contractor who self performs a portion of the work, and is pre-qualified to perform that category of work, may subcontract that portion of the work, but shall not be required to do so. When a bidder is unable to achieve the established SBE goal, the bidder must demonstrate that a good faith effort to do so was made. Such a good faith effort should include the following:

- 2.4.1.1 Attendance at the pre-bid meeting.
- 2.4.1.2 Using the City of Madison's directory of certified SBEs to identify SBEs from which to solicit bids.
- 2.4.1.3 Assuring that SBEs are solicited whenever they are potential sources.
- 2.4.1.4 Referring prospective SBEs to the City of Madison Affirmative Action Division for certification.
- 2.4.1.5 Dividing total project requirements into smaller tasks and/or quantities, where economically feasible, to permit maximum feasible SBE participation.
- 2.4.1.6 Establishing delivery schedules, where requirements permit, which will encourage participation by SBEs.
- 2.4.1.7 Providing SBEs with specific information regarding the work to be performed.
- 2.4.1.8 Contacting SBEs in advance of the deadline to allow such businesses sufficient time to prepare a bid.
- 2.4.1.9 Utilizing the bid of a qualified and competent SBE when the bid of such a business is deemed reasonable (i.e. 5% above the lowest bidder), although not necessarily low.
- 2.4.1.10 Contacting SBEs which submit a bid, to inquire about the details of the bid and confirm that the scope of the work was interpreted as intended.
- 2.4.1.11 Completion of Cover Page (page C-6), Summary Sheet (page C-7) and SBE Contact Reports (pages C-8 and C9) if applicable.

2.4.2 Reporting SBE Utilization and Good Faith Efforts

The Small Business Enterprise Compliance Report is to be submitted by the <u>bidder</u> with the bid: This report is due by the specified bid closing time and date. Bids submitted without a completed SBE Compliance Report as outlined below may be deemed non-responsible and the bidder ineligible for award of this contract. Nothwithstanding any language to the contrary contained herein, the City may exercise its discretion to allow bidders to correct or supplement submissions after bid opening, if the minor discrepancy, bid irregularity or omission is insignificant and not one related to price, quality, quantity, time of completion, performance of the contract, or percentage of SBE utilization.

- 2.4.2.1 If the Bidder <u>meets or exceeds</u> the goal established for SBE utilization, the Small Business Enterprise Compliance Report shall consist of the following:
 - 2.4.2.1.1 Cover Page, Page C-6; and
 - 2.4.2.1.2 Summary Sheet, C-7.
- 2.4.2.2 If the bidder <u>does not meet</u> the goal established for SBE utilization, the Small Business Enterprise Compliance Report shall consist of the following:
 - 2.4.2.2.1 Cover Page, Page C-6;
 - 2.4.2.2.2 Summary Sheet, C-7; and
 - 2.4.2.2.3 **SBE Contact Report,** C-8 and C-9. (A <u>separate</u> Contact Report must be completed for <u>each applicable</u> SBE which is <u>not</u> utilized.)

2.5 Appeal Procedure

A bidder which does not achieve the established goal and is found non-responsible for failure to demonstrate a good faith effort to achieve such goal and subsequently denied eligibility for award of contract may appeal that decision to the Small Business Enterprises Appeals Committee. All appeals shall be made in writing, and shall be delivered to and received by the City Engineer no later than 4:30 PM on the third business day following the bidder's receipt of the written notification of ineligibility by the Affirmative Action Division Manager. Postmark not acceptable. The notice of appeal shall state the basis for the appeal of the decision of the Affirmative Action Division Manager. The Appeal shall take place in accordance with Madison General Ordinance 33.54.

2.6 SBE Requirements After Award of the Contract

The successful bidder shall identify SBE subcontractors, suppliers and vendors on the subcontractor list in accordance with the specifications. The Contractor shall submit a detailed explanation of any variances between the listing of SBE subcontractors, vendors and/or suppliers on the subcontractor list and the Contractor's SBE Compliance Report for SBE participation.

No change in SBE subcontractors, vendors and/or suppliers from those SBEs indicated in the SBE Compliance Report will be allowed without prior approval from the Engineer and the Affirmative Action Division. The contractor shall submit in writing to the City of Madison Affirmative Action Division a request to change any SBE citing specific reasons which necessitate such a change. The Affirmative Action Division will use a general test of reasonableness in approving or rejecting the contractor's request for change. If the request is approved, the Contractor will make every effort to utilize another SBE if available. The City will monitor the project to ensure that the actual percentage commitment to SBE firms is carried out.

2.7 SBE Definition and Eligibility Guidelines

8

A Small Business Enterprise is a business concern awarded certification by the City of Madison. For the purposes of this program a Small Business Enterprise is defined as:

- A. An independent business operated under a single management. The business may not be a subsidiary of any other business and the stock or ownership may not be held by any individual or any business operating in the same or a similar field. In determining whether an entity qualifies as a SBE, the City shall consider all factors relevant to being an independent business including, but not limited to, the date the business was established, adequacy of its resources for the work in which it proposes to involve itself, the degree to which financial, equipment leasing and other relationships exist with other ineligible firms in the same or similar lines of work. SBE owner(s) shall enjoy the customary incidents of ownership and shall share in the risks and profits commensurate with their enjoyment interests, as demonstrated by an examination of the substance rather than form or arrangements that may be reflected in its ownership documents.
- B. A business that has averaged no more than \$4.0 million in annual gross receipts over the prior three year period and the principal owner(s) do not have a personal net worth in excess of \$1.32 million.

Firm and/or individuals that submit fraudulent documents/testimony may be barred from doing business with the City and/or forfeit existing contracts.

SBE certification is valid for one (1) year unless revoked.

SECTION D: SPECIAL PROVISIONS

ANNUAL CONSTRUCTION & RECONSTRUCTION OF CONCRETE SIDEWALK & INCIDENTAL CONCRETE CURB & GUTTER WORK ORDERED (DISTRICT 5) BY THE COMMON COUNCIL CONTRACT NO. 8632

It is the intent of these Special Provisions to set forth the final contractual intent as to the matter involved and shall prevail over the Standard Specifications and plans whenever in conflict therewith. In order that comparisons between the Special Provisions can be readily made, the numbering system for the Special Provisions is equivalent to that of the Specifications.

Whenever in these Specifications the term "Standard Specifications" appears, it shall be taken to refer to the City of Madison Standard Specifications for Public Works Construction and Supplements thereto.

SECTION 102.11 BEST VALUE CONTRACTING

This Contract shall be considered a Best Value Contract if the Contractor's bid is equal to or greater than \$70,000 for a single trade contract; or equal to or greater than \$341,500 for a multi-trade contract pursuant to MGO 33.07(7).

SECTION 104 SCOPE OF WORK

The Contractor shall perform repair work primarily throughout Aldermanic District 5. This work includes replacing defective sidewalk, curb and gutter, sidewalk ramps including truncated domes (supplied by the City of Madison) and associated work. A list of repair locations and an area map have been provided within these Special Provisions for reference.

The Contractor shall also install new sidewalk and concrete bus pads at those locations designated by the Common Council, and as directed by the Engineer.

SECTION 104.3 CHANGES IN THE WORK

The quantities of the items listed in this Contract are estimates only, based upon sidewalks marked in the 5th Aldermanic District. The quantities of the items are subject to change.

The City reserves the right to decrease or increase any of the quantities of the items bid upon without any change in the unit price bid, unless by mutual agreement by both the Contractor and the City.

If the quantity of any item is reduced, such decrease **SHALL NOT** constitute a claim for damages by the Contractor for loss of anticipated profits, **NOR** shall the Contractor be compensated for any overhead, equipment, material, and labor charges, or any other costs incurred in the expectation of any quantity of work originally estimated in the Contract.

SECTION 104.4 INCREASE OR DECREASE QUANTITIES

The Contractor shall note that some bid item quantities may increase or decrease based on what is encountered in the field. If the actual field conditions vary from the plan quantity, no additional compensation shall be given for increasing or decreasing quantities. Any overruns shall be paid for under the appropriate bid item(s) without any penalty or change to the bid item price for the associated bit item. The Contractor shall not be reimbursed for any deletions to the contract. No change to the unit bid price will be allowed for changes to the quantities.

The City reserves the authority to delete or add any number of these systems from the Contract. Should this occur the Contractor shall not be eligible for any additional compensation for the remainder of the systems.

SECTION 104.10 CLEANING UP

Remaining concrete dust and slurry shall be cleaned and removed from sidewalk surface as well as surrounding railings, sidewalk, pavement, driveways, landscaping, or other objects in the vicinity of work upon completion of concrete sawcutting.

Excess concrete from finishing operations and from spillage into SASs and inlets and on adjacent sidewalk and/or street shall be removed immediately.

This work shall be incidental to operations connected with this contract.

SECTION 105.12 COOPERATION OF THE CONTRACTOR

The City of Madison has been given to understand that work may be undertaken by others in approximately the same time frame in District 5 as this proposed project. This contract shall not be responsible for removing/replacing sidewalk within the limits of the other reconstruction projects. A separate contract shall be awarded to sawcut trip hazards. This work may be ongoing at the same time. It shall be the Contractor's responsibility to verify this information and subsequent changes in the scheduling of the work by others and to make corrections in his/her construction timetable as required. The Contractor shall coordinate the work under this contract with the work by others stated below.

Sidewalk and curb repair/replacement projects including:

*Horizontal Sawcutting of Concrete Sidewalk, District 5 (Contract 8633)
* S Owen, Caromar, Keating Resurfacing w/ Utilities (Contract 8622)
*Sidewalk, Curb & Gutter, and Concrete Pavement Patches, Citywide Installation and Repair - 2022 (Contract 8634)
*University Ave Reconstruction
*Public Works Projects in District 5

Projects and/or Streets may be deleted or added to the above list.

SECTION 107.1 PUBLIC CONVENIENCE AND SAFETY

The Contractor shall strictly adhere to Section 182.0175, Wisconsin Statutes, regarding notification and location of utilities, including but not limited to three working days advance notice. The Contractor shall notify the Diggers Hotline at 1-800-242-8511 before moving onto and starting work on each of the various streets.

The Contractor shall schedule the operations so as to cause a minimum of interruption, interference or disturbance to the operation of stores, businesses, office buildings, hotels, churches, etc., and to allow access by pedestrians and emergency, delivery and service vehicles at all times.

The contractor shall coordinate work with other construction projects in District 5 so that sidewalk is open on one side of the street at all times.

The contractor shall not work on sidewalks on streets within two blocks of schools while in session.

If sidewalk exists on both sides of any given block, the Contractor shall complete all repairs and reopen the sidewalk on one side of the block before beginning repairs on the opposite side of the block.

The Contractor shall not progress through the Aldermanic District in a random fashion. A single ward of the district shall be completed before moving into another ward unless otherwise directed by the Engineer.

The Contractor shall properly barricade and light all work areas in accordance with the City of Madison Standards for Sidewalk and Bike Closures and the State of Wisconsin Standard Detail Drawing S.D.D. 15D30-1.

Access to all driveways within the project limits shall be maintained whenever possible. During times when work is through a driveway or will prevent access to driveways, the Contractor shall notify all residents, a minimum of 48 hours in advance, if vehicular access cannot be provided to their property. All residential driveway access shall be restored within ten (10) days of removal, including concrete cure time and asphalt paving.

Access to commercial driveways and multi-family units shall be maintained at all times unless arrangements are made with the property owner and approved by the Engineer. No additional compensation shall be given for maintaining access.

At locations with sidewalk repairs through driveways, if curing concrete is not in place prior to the weekend, ³/₄" crushed stone or crushed concrete shall be furnished and installed by the Contractor to allow for weekend access unless otherwise directed by the Engineer. All cost for the furnishing and installation and removal of ³/₄" crushed stone or crushed concrete shall be incidental to the various items of construction.

SECTION 107.13 TREE PROTECTION SPECIFICATIONS

107.13(c) SIDEWALK EXCAVATION & INSTALLATION

The City Forester will review sidewalk that is marked for removal and adjacent to street trees. Forestry will mark sidewalk with "NRC" (No Root Cutting) next to trees that sidewalk removal and replacement has a greater potential to damage tree roots. The Contractor shall proceed in the following sequence to repair sidewalk marked with NRC as follows:

1. Place a yellow ribbon around the tree marked NRC at approximately 4-feet from the ground in order to highlight these trees for the equipment operator removing the concrete;

2. Ribbon shall remain until forms have been removed;

Carefully remove the concrete sidewalk so marked and those adjacent sidewalk sections six
 (6) feet on either side of the visible root flair without damaging roots;

4. At the City's discretion, install a type II barricade;

5. Await inspection by Forester, who shall determine which roots can or cannot be cut or shaved and communicate his/her findings to the Contractor and the Engineering Construction Inspector. After the Contractor notifies the City Forestry staff that the removals are complete and ready for their determination, the City Forestry staff shall respond by then end of next work day. Rain days, weekends and holidays do not count as a work day for this purpose.

6. Proceed to cut or shave roots in the presence and under the direction of the Forester;

7. Install the granular sub-base, 3-inch minimum depth if the sub-grade is not acceptable, and new concrete sidewalk, 5-inch minimum depth;

8. Remove ribbon.

At locations where the sidewalk is to be removed and replaced that are adjacent to street trees that are not marked "NRC", the Contractor can remove the concrete and underlying soil to sub-grade without notification to the City Forestry Representative. The Contractor and the City shall review the construction site for privately owned trees (on private property, but near the sidewalk to be removed) that could require

Rev. 01/21/2022-8632contractBoilerplateSBE (28).doc

the above process. In those cases, the trees shall be reviewed on a case-by-case basis with the property owner.

Contractor shall not cut any roots that are 3" or larger in diameter without prior permission from the City Forestry Representative for sidewalk installation or repair within five (5) feet of any tree located in the terrace as measured from the outside edge of the tree trunk or visible aboveground portion of the root system. In situations where root severing has to occur, the root cutting will be clean cuts – not jagged or ripped. The use of a Backhoe to clean cut tree roots is NOT acceptable. All roots over one (1) inch in diameter that are damaged shall be cleanly cut immediately back of the damaged section on the same day of excavation. Exposed roots should be covered as soon as excavation and installation are complete.

107.13(d) ROOT CUTTING / ROOT GRINDING

Roots shall be cut or ground as specified by the City Forestry Representative. This cutting or grinding shall require the use of tools such as: stump grinders; lopping shears; root saws; sawzall; front mounted stump or wheel grinders; and chainsaws. Unless otherwise specified the Contractor shall be paid per linear foot for Root Cutting for the length of the NRC Curb or NRC sidewalk, with a maximum length of fifteen (15) linear feet per NRC location, more specifically as follows:

ROOT CUTTING - SIDEWALK

DESCRIPTION

This item shall include all root cutting and / or root grinding as determined by the City Forestry Representative for roots under removed sidewalk that has been marked with "NRC" for No Root Cut until further inspection. Work under this item shall include all work, materials, labor and incidentals necessary to cut or grind the root, using proper tools as prescribed by the City Forestry Representative.

METHOD OF MEASUREMENT

Root Cutting – Sidewalk shall be measured per linear foot of sidewalk that is marked with "NRC" in the field, with a maximum measurement of 15 linear feet per tree location.

BASIS OF PAYMENT

Root Cutting – Sidewalk shall be measured as described above which shall be full compensation for all work, materials and incidentals to complete the work as described above regardless of the degree of difficulty per given location.

SECTIONS 107.2 PROTECTION AND RESTORATION OF PROPERTY AND PROPERTY MONUMENTS

Care shall be taken not to disturb property irons, sodded areas, landscaping, and retaining walls on private property. The Contractor shall use care around all existing trees, plantings, fences, walls, steps and driveways that are to remain. Damage to these items during construction shall be repaired or replaced at the Contractor's expense.

Sidewalk forms, form pins and all other items incidental to the work shall not be left or stored on the sidewalk or on private property.

SECTION 107.6 DUSTPROOFING

Whenever sawcutting of concrete is required, the sawcutting shall be done by a means that will eliminate any dust.

The Contractor shall take all necessary steps to control dust arising from operations connected with this contract. When ordered by the Engineer, the Contractor shall dustproof the construction area by using power sweepers and water. Dustproofing shall be incidental with operations connected with this contract.

SECTION 107.7 MAINTENANCE OF TRAFFIC

Lane closures on arterial and collector streets shall require a Traffic Control Plan approved by Alexandra Heinritz, City Traffic Engineering, <u>aheinritz@cityofmadison.com</u>, 267-1102. The Contractor shall not start work within the arterial or collector street lane closure area until the Traffic Engineering Department has approved the Traffic Control Plan and traffic control devices have been installed, in accordance with the approved plan. Failure of the Contractor to obtain approval of a Traffic Control Plan, as specified above, may prevent the Contractor from starting work and shall be considered a delay of the project, caused by the Contractor. Peak hour traffic restrictions may apply as directed by the Traffic Engineer. No work shall occur during peak hour traffic times on collector and arterial streets and as directed by the Engineer. Peak hour traffic times are 7:00 a.m. to 8:30 a.m. and 4:00 p.m. to 5:30 p.m.

On-street parking may be removed by the Contractor to facilitate sidewalk construction and maintain traffic flow. The Contractor shall notify the Traffic Engineering Department forty-eight (48) hours in advance of proposed parking removal. The Contractor shall obtain from the City and place "No Parking" portables, "No Parking" cardboard signs or meter bags whichever is applicable for the particular street. "No Parking" must be posted in advance of construction.

On streets without time restricted parking, the Contractor shall post said streets at least forty eight (48) hours prior to beginning work with "No Parking" signs legibly marked with the date and time of restricted parking. The Contractor shall notify the Police Department Traffic Bureau at 266-4622 during regular hours or the Police Dispatcher after regular hours stating the construction company name, the contract number, the street or streets posted, the time and date posted, and shall request the police department personnel check the posting.

On streets with time restricted parking, the Contractor shall post said street at least twelve hours prior to beginning work with "No Parking" signs legibly marked with the date and time of restricted parking. The Contractor shall notify the Police Department Traffic Bureau at 266-4622 during regular hours or the Police Dispatcher after regular hours stating the construction company name, the contract number, the street or streets posted, the time and date posted, and shall request the police department personnel check the posting.

On all streets where residential permit parking is allowed, the Contractor shall post said street at least forty-eight (48) hours prior to beginning work with "No Parking" signs legibly marked with the date and time of restricted parking. Residential permit parking zones are indicated with a zone number on a lower corner of the permanent time restriction sign. The Contractor shall notify the Police Department Traffic Bureau at 266-4622 during regular hours or the Police Dispatcher after regular hours stating the construction company name, the contract number, the street or streets posted, the time and date posted, and shall request the police department personnel check the posting.

"No Parking" signs shall be posted a minimum of three (3) feet above curb elevations. If no work is begun on the posted street within two (2) days of the posted start date, the Contractor shall remove the "No Parking" signs and repost the street when ready to begin work on that street.

The Contractor shall maintain two-way traffic during the performance of all work covered by the contract.

Traffic control shall consist of furnishing and maintaining all provisions for traffic control in accordance with the Federal Highway Administrations "Manual on Uniform Traffic Control Devices" (MUTCD) and the City of Madison Standards for sidewalk and bikeway closures and the State of Wisconsin Standard Detail Drawing S.D.D. 15D 30-1.

No construction equipment or materials shall be stored in the peak hour restriction roadway or street right-of-way that is open to traffic during non-working hours.

Rev. 01/21/2022-8632contractBoilerplateSBE (28).doc

The work shall be arranged so that there is a minimum of interference with ingress and egress to private property. The Contractor shall furnish and install 3/4" crushed stone or crushed concrete on walkways and driveways as directed by the Engineer. All costs for this work shall be incidental to the various items of construction.

This contract does not include a separate contract item for Traffic Control. All the work herein before prescribed, required and performed will not be separately measured for payment, but will be considered incidental to other items in the contract.

SECTION 107.8 NOTIFICATION WHEN CLOSING STREET

The Contractor shall not remove traffic signs. For removal and replacement of traffic and parking signs, contact the City of Madison Traffic Engineering Operations, 1120 Sayle Street, 266-4767, 8:00 a.m. to 4:00 p.m., a minimum of one (1) working day in advance of when any existing signs need to be removed. This service is provided free of charge. If the Contractor removes the signs, the Contractor will be billed for the reinstallation of, and any damage to, to signing equipment.

SECTION 107.9 BARRICADES, WARNING SIGNS AND FLAGMEN

Should the Contractor require occupying a lane of traffic during non-peak hours, an electric arrow board and appropriate signing will be required. The cost of the arrow board and signing shall be at the Contractor's expense.

The Contractor shall barricade and light all work areas in accordance with the Federal Highway Administrations "Manual on Uniform Traffic Control Devices" (MUTCD).

Electric lighting (flashers) shall be used for lighting of work areas. Type II barricades shall be used for all work in the sidewalk, drive apron, and curb and gutter area. All costs pertaining to the above work shall be at the Contractors expense.

SECTION 109.2 PROSECUTION OF THE WORK

The Contractor shall begin work for this project on or before <u>APRIL 25, 2022</u>. Work shall begin only after the start work letter is received. If it is desirable to begin work before the above-mentioned date, the Contractor shall establish a mutually acceptable date with the City Engineer. The Contractor shall limit workdays to 7:00 a.m. to 7:00 p.m. No work shall be allowed on Sundays and holidays unless approved by the Engineer.

All work shall be completed on or before **<u>SEPTEMBER 16, 2022</u>**.

The Contractor shall work such overtime as required by the Engineer to meet the requirements of this project at no additional cost to the City.

The time of completion will be computed in accordance with Section 109.7 of the Standard Specifications starting with the latest start date shown above or the actual date work begins whichever is sooner.

- A. In the event that the Contractor fails to shown an acceptable rate of progress, the Contractor will be notified in writing of such and have seven (7) calendar days in which to resume work. Failure to respond to said notice, would subject the Contractor to paragraph C. of this section.
- B. The Contractor shall furnish a minimum of one (1) complete working crew in order to insure the completion of the work contemplated by this contract.

A complete working crew shall consist of at least the following personnel:

1. One Foreman

- 2. One Cement Finisher
- 3. Two Laborers for Concrete Work
- 4. Grading force sufficient to prepare sufficient grade ahead of form setting and concrete work in order that concrete work shall not be delayed.
- 5. Backfilling and cleanup force sufficient to restore disturbed areas within one (1) work day after concrete is cured.
- C. There shall be deducted from any monies due or that may become due the Contractor, the sum of \$425.00 for each and every work day that the Contractor shall fail to provide the working forces as specified in paragraph B above. This sum shall be considered and treated not as a penalty but as fixed, agreed and liquidated damages due the City of Madison from the Contractor by reason of inconvenience to the public, added costs of engineering and supervision, maintenance of detours and other items which have caused an expenditure of public funds resulting from his/her failure to comply with the requirements of paragraph A above.
- D. Where any deductions from or forfeitures of payment in connection with the work of this contract are duly and properly declared or imposed against the Contractor, in accordance with the terms of this contract, State Laws, or Ordinances of the City, the total amount thereof may be withheld from any money whatsoever due or to become due the Contractor under the contract, and when deducted, shall be deemed and taken as payment in such amount.
- E. A "Work Day" shall be any day that a Contractor can work on a project and it would or does necessitate an Engineer or Inspector on the project for any part of the day. If inclement weather curtails construction, the Engineer shall decide what portion, if any part of a day, shall be called a "Work Day". Work days may be counted to the nearest one-half day. A record of work days shall be kept on the job by the Engineer or Inspector.

SECTION 109.3 LIMITATIONS OF OPERATIONS

Sidewalk and driveway aprons in residential areas shall be replaced within three (3) work days after it has been made impassable or removed.

Sidewalk, driveways, and drive aprons adjoining multi-family units and business properties shall be replaced within twenty-four (24) hours after being made impassable or removed. This does not eliminate the requirement for maintaining driveway access to multi-family unit and commercial properties at all times as described in Section 107.1 within these Special Provisions.

The Contractor shall properly barricade all work areas until all patching, topsoil, seed and matting work is complete.

SECTION 109.14 MOBILIZATION

This contract does not include a separate contract item for Mobilization. All the work herein before prescribed, required and performed will not be separately measured for payment, but will be considered incidental to other items in the contract.

SECTION 201 EXCAVATION CUT

The cost of excavating and preparation of subgrade including subbase, backfilling, and disposal of surplus materials shall be incidental to the new sidewalk Bid Items 5-Inch Concrete Sidewalk and 7-Inch Concrete Sidewalk & Drive.

At locations where excavation is required at a depth greater than seven (7) inches for 5-Inch Concrete Sidewalk, the amount over seven inches shall be paid for at the unit price as Excavation Cut and the difference to be backfilled shall be paid for at the unit price as Crushed Stone.

At locations where excavation is required at a depth greater than nine (9) inches for 7-Inch Concrete Sidewalk and Drive, the amount over nine inches shall be paid for at the unit price as Excavation Cut and the difference to be backfilled shall be paid for at the unit price as Crushed Stone.

SECTION 210 EROSION CONTROL

Material stored at the project site, for use as backfill materials shall be stored in such a manner that will not result in runoff of stockpiled material into streets or drainage facilities in the event of rain. Excavated materials and imported backfill materials stored on street and sidewalks pavements shall be removed from the street and sidewalk pavements by hand shoveling and brooming at the end of each work day.

SECTION 301.8 PROTECTION OF THE CONCRETE

The Contractor shall protect all concrete work subjected to cold weather. Protection of same shall be done in accordance with Madison Standard Specifications. The Contractor shall protect all concrete work against damage or defacement of any kind until it has been accepted by the City. Concrete not acceptable to the Engineer, shall be removed and replaced, or repaired to the satisfaction of the Engineer. All costs pertaining to the above work shall be at the Contractor's expense.

SECTION 303 CONCRETE SIDEWALKS, CONCRETE DRIVEWAYS, CONCRETE MOUNTABLE MEDIAN ISLAND NOSE AND STEPS OF CONCRETE MASONRY

Existing concrete, asphalt mixes, or other types of material used to shim raised sidewalks, shall be removed from adjacent sidewalk stones prior to placing new sidewalk.

All debris shall be removed from excavated areas prior to placement of the topsoil, crushed stone, and asphalt material.

Where directed by the Engineer, and in accordance with the requirements of Section 302.2(d) and 303.2(d) of the Standard Specifications, the Contractor shall install expansion joint filler.

SECTION 303.2(n) CURB RAMP DETECTABLE WARNING FIELD

MATERIALS

This section shall be revised to include The City of Madison shall furnish the Detectable Warning Fields.

The Contractor shall contact City of Madison Engineering Services, 1600 Emil Street, 608-266-4430, during regular business hours, a minimum of one working day in advance to schedule pick-up of the cast iron plates. The Contractor shall pick up the cast iron plates between the hours of 7:30 a.m. and 8:00 a.m.

SECTION 303.2(o) TREE GRATES

MATERIALS

This section shall be revised to include The City of Madison shall furnish Tree Grate 4'x8' (Including Frame).

The Contractor shall contact City of Madison Forestry, 1402 Wingra Creek Parkway, 608-266-4816, during regular business hours, a minimum of one working day in advance to schedule pick-up of the tree

grates and frames. Contractor shall pick up tree grates and frames between the hours of 7:00 a.m. and 2:30 p.m.

The Contractor shall contact City of Madison Forestry at (608) 266-481 during regular business hours, a minimum of one working day in advance to schedule salvaged tree grate pick-up by Forestry.

DESCRIPTION

This work shall consist of installing tree grates as shown on SDD 3.15 and as herein provided.

CONSTRUCTION

The location of each grate shall be marked on the pavement or curb by the City Forester.

Install tree grates according to manufacturer's instructions and as shown on the details to provide installation on a true, flat plane.

Concrete installation under the grate frame shall be formed or cut back flush with the inside edge of the grate frame.

The Contractor shall excavate a minimum of three feet in depth in the location of the proposed tree grate to ensure location is suitable for tree planting. Any obstructions shall be reviewed by City Forestry for tree suitability and possible tree grate location adjustment.

The Contractor shall fill/plug the center tree hole of all grates that do not have trees in areas that are open to pedestrians as a result of the tree plantings not occurring until November. The surface shall be level with the surface of the tree grate. Tree hole shall be filled/plugged with a piece of plywood wired to the grate. A traffic barrel shall be screwed to the top of the plywood. The Contractor shall support the center of the tree grate for those that do not have trees to prevent them from being broken. Unsupported grates broken before tree planting occurs (up to one calendar year if tree planting is by others) shall be the responsibility of the Contractor to replace.

METHOD OF MEASUREMENT

Tree grates as described above shall be measured by the unit, each, installed and accepted in place.

All tree location test holes shall be considered incidental to the tree grate.

BASIS OF PAYMENT

Payment for Tree Grate as described above, measured as provided above, will be paid for at the contract unit price each, which price shall be payment in full for installing tree grates and washed stone, reinforcing steel; and for furnishing all labor, tools, equipment and incidentals necessary to complete this item of work.

SECTION 305.2 REMOVE & REPLACE 5 INCH CONCRETE SIDEWALK-SIDEWALK REPLACEMENT PROGRAM; REMOVE & REPLACE 7 INCH CONCRETE SIDEWALK & DRIVE-SIDEWALK REPLACEMENT PROGRAM

DESCRIPTION

All sidewalk removed at crosswalks shall be replaced with 7 inches of concrete. Concrete walk and drive apron shall consist of removing and replacing existing concrete walk and drive apron where designated by the Engineer in accordance with section 303.3 of The City of Madison Standard Specifications except as modified herein. Removal and replacement of sidewalk and drive aprons shall include all costs for excavating, replacement of disturbed sub-base material with four inches (4") of 3/4" crushed stone or crushed concrete, grade preparation, tree root removal, expansion joints and disposal. Tree root removal shall be completed in accordance with section 107.13 Tree Protection Specification.

Removal of sidewalks and drive aprons shall include excavation of existing material including asphalt material, up to one (1) foot on each side of the sidewalk or drive aprons, as the case may be, except all work done in the vicinity of any tree located in the terrace shall be completed in accordance with section 107.13 Tree Protection Specification. All material shall be hauled from the site. At no time shall any material be deposited on private property or terrace areas.

Existing concrete, asphalt mixes or other types of material used to shim raised sidewalks shall be removed from adjacent sidewalk stones prior to placing new sidewalk.

After the new sidewalks have been constructed and the forms removed, the excavated areas adjacent to the sidewalk shall be back filled immediately with the appropriate material; topsoil, crushed stone, concrete or asphalt mix.

The cost of placing and compacting select backfill shall be incidental to this item.

Transverse full depth sawcuts shall be incidental to the removal item.

All debris shall be removed from the excavated areas prior to placement of the topsoil.

The Contractor shall take precautions during construction operations not to disfigure, scar, or impair the health of any tree on public or private property.

The Contractor shall remove tree roots from existing live trees in accordance with section 107.13 Tree Protection Specification.

Tree roots ends one-half inch (1/2") and up which are severed shall be cut in accordance with section 107.13 Tree Protection Specification. The tree root ends shall be back filled with soil or other suitable means immediately following the cutting.

Sidewalk and driveway aprons in residential areas shall be replaced within three (3) work days after it has been made impassable or removed. Sidewalk, driveways, and drive aprons adjoining multifamily units and business properties shall be replaced within twenty-four (24) hours after being made impassable or removed.

METHOD OF MEASUREMENT

Concrete sidewalk shall be measured by area in square feet.

BASIS OF PAYMENT

The contract unit price shall be paid as per Section 303.3(b) of The City of Madison Standard Specifications except that the unit price shall include: removal of sidewalk or drive apron; asphalt sawcut; fill; topsoil; seed and matting.

SECTION 402 ASPHALT CONSTRUCTION

Asphalt pavement, installed with this contract, shall conform to all the pertinent requirements of Section 402 of the Standard Specifications except as modified herein.

For temporary sidewalks the mixture shall be installed one (1) inch in compacted thickness and to the width designated in the field by the Engineer. The existing base or foundation shall be leveled and mechanically compacted.

Patching along curb and gutter, driveways, sidewalks, and other areas shall be done at the locations and to dimensions and depths as laid out in the field by the Engineer. Tack coat shall be applied to all adjacent existing concrete and Asphalt surfaces.

The unit price bid for HMA pavement shall include the cost of tack coat materials.

BID ITEM 40202 - HMA PAVEMENT 4 LT 58-28 S

METHOD OF MEASUREMENT

HMA Pavement 4 LT 58-28 S shall be measured by the area in square yard.

BID ITEM 90001 - HIGH EARLY STRENGTH CONCRETE, REMOVE AND REPLACE 7-INCH CONCRETE SIDEWALK -SIDEWALK REPLACEMENT PROGRAM

The Contractor shall use high early strength concrete on driveways and sidewalks in areas designated by the Engineer.

BID ITEM 90002 – BUS PAD

DESCRIPTION

This item involves the construction of new 5" concrete bus pads at locations specified in these Special Provisions. Additional locations may be added. Madison Metro staff will mark specific bus pad locations on the curb.

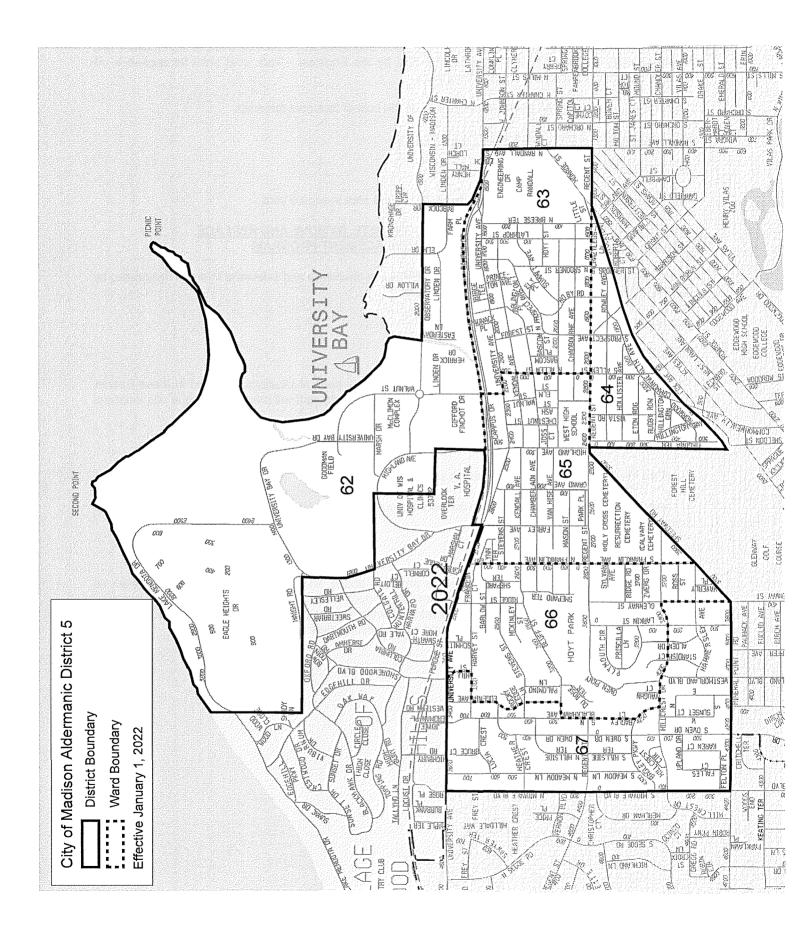
METHOD OF MEASUREMENT

Bus Pad shall be measured by the area in square feet.

In cases where sidewalk is required to connect the bus pad to the mainline walk, it shall be paid in square feet under this item.

BASIS OF PAYMENT

The contact price for Bus Pad, measured as provided above, shall be payment in full for the work as outlined above, including: excavation, disposal of removed material; preparation of subgrade including subbase; for furnishing and placing 5" concrete sidewalk, finishing and protecting; fill, topsoil, seed and matting, and for all labor, tools, equipment and incidentals necessary to complete the work.



	District 5 Sidewalk Repairs Contract #8632												
Ward	Address	Frontage	Remove & Replace 5" Sidewalk (SF)	Remove & Replace 7" Sidewalk (SF)	5" New Sidewalk (SF)	7" New Sidewalk (SF)	Remove Concrete SW & Drive (SF)	Bus Pads (SF)	Remove & Replace C&G (LF)	Adj. MH (EA)	Detectable Warning Field (SF)	Comments	
062	1 Gifford Pinchot Dr	Highland Ave						30.0				(05-13) E side of Highland Ave, N of VA Hospital signal. Bus pad only (approx. 10'x3'). Proposed location is at BOW, may need easement to install.	
062	2500 Overlook Terr	Highland Ave						30.0				(05-12) W side of Highland Ave, S of VA Hospital signal. Bus pad only (approx. 10'x3'). Shorewood Hills address, on Highland Ave, VA Hospital.	
063	11 N Allen St	N Allen St	32.0			1				1	1		
063	11 N Allen St	N Allen St	159.9			1						@dw	
063	111 N Allen St	N Allen St	53.3	· · · · · · · · · · · · · · · · · · ·		1	1				1		
063	115 N Allen St	N Allen St	159.9							1	1	@dw	
063	117 N Allen St	N Allen St	53.3										
063	203 N Allen St	N Allen St	26.7	· · · · · · · · · · · · · · · · · · ·							1		
063	215 N Allen St	Kendall Ave	26.7								1		
063	1900 Arlington Pl	Arlington Pl	26.7			1	1	<u> </u>					
063	1902 Arlington Pl	Arlington Pl	133.3			1		<u> </u>			1		
063	1908 Arlington Pl	Arlington Pl	53.3			1		<u> </u>		[1	@dw	
063	1908 Arlington Pl	Arlington Pl	53.3				1		[private tree	
063	1915 Arlington Pl	Arlington Pl	26.7					<u> </u>				@dw	
063	1920 Arlington Pl	Chamberlain Ave	26.7			1						@dw	
063	1920 Arlington Pl	Chamberlain Ave	26.7			1							
063	1937 Arlington Pl	Arlington Pl	80.0			1						behind stairs, Verify if should do all	
063	1937 Arlington Pl	Arlington Pl	26.7								1	behind stairs	
063	1937 Arlington Pl	Arlington Pl	53.3			1							
063	121 Bascom Pl	Bascom Pl	26.7						1				
063	114 N Breese Ter	Hoyt St		32.0								@dw	
063	124 N Breese Ter	Hoyt St		42.0							8	ramp	
063	124 N Breese Ter	N Breese Ter	26.7										
063	124 N Breese Ter	N Breese Ter	26.7										
063	140 N Breese Ter	N Breese Ter	32.0										
063	148 N Breese Ter	N Breese Ter	138.6										
063	148 N Breese Ter	Summit Ave		111.9								asphalt@dw	
063	2 N Breese Ter	Regent St		42.0							8	ramp	
063	210 N Breese Ter	N Breese Ter	53.3										
063	26 N Breese Ter	Chadbourne Ave	58.6										
063	26 N Breese Ter	Chadbourne Ave	32.0							L			
063	26 N Breese Ter	N Breese Ter	32.0			ļ				L			
063	306 N Breese Ter	N Breese Ter	159.9										
063	310 N Breese Ter	N Breese Ter	106.6			ļ		<u> </u>		L			
063	314 N Breese Ter	N Breese Ter	26.7				ļ			L	ļ	pl@1609 university, 1 stone	
063	314 N Breese Ter	N Breese Ter	32.0							<u> </u>	ļ		
063	323 N Breese Ter	University Ave	45.0			ļ						UW, By Engineering Centers bldg, mainline & terrace	
063	323 N Breese Ter	N Randall Ave		56.0		ļ		<u> </u>		<u> </u>	8	ramp@Dayton	
	323 N Breese Ter	N Randall Ave	144.0					·		I	l	UW manhole within	
063	323 N Breese Ter	N Randall Ave	64.0									UW	
063	323 N Breese Ter	N Randall Ave	64.0			<u> </u>		<u> </u>		 		UW	
063	323 N Breese Ter	N Randall Ave	144.0							ļ		UW	
063	323 N Breese Ter	N Randall Ave		120.0						ļ	8	UW ramp	
063	323 N Breese Ter	University Ave	40.0							l		UW, by Engineering Bldg	
063	323 N Breese Ter	University Ave	80.0			1					L	UW, by bus shelter, Engineering Bldg	

-

						Distric	t 5 Sidewalk	Repairs				
						c	ontract #863	32				
Ale Martine and Ale		a Sili noti ta Seta					Remove					
		 A state of the second se	Remove &	and the second states of the second	5" New	7" New	Concrete	Bus	Remove &	576°° A 9767	Detectable	
Ward	Address	Frontage	Replace 5"	Replace 7"	Sidewalk		SW &	Pads	Replace	MH	Warning	Comments
			Sidewalk (SF)	Sidewalk (SF)	(SF)	(SF)	Drive (SF)	(SF)	C&G (LF)	(EA)	Field (SF)	
063	323 N Breese Ter	University Ave	64.0	anna a ca an Tula cui dhalla	a de della consella del se ser		1					UW, by Engineering Bldg
063	323 N Breese Ter	University Ave	128.0		1	1						UW, by Engineering Bldg
063	323 N Breese Ter	University Ave	128.0					<u> </u>				UW
063	323 N Breese Ter	University Ave	64.0					<u> </u>				luw
063	323 N Breese Ter	University Ave	60.0						1			UW, by Mechanical Eng blgd
063	323 N Breese Ter	Monroe St		60.0							16	Ramp across from field house, median island by Regent St
063	323 N Breese Ter	Monroe St		32.0				<u> </u>				@dw
063	323 N Breese Ter	Monroe St		64.0							8	ramp @ Randall intersection
063	323 N Breese Ter	Monroe St	64.0						1	<u> </u>		across from 1429, SAS in section, by path
063	323 N Breese Ter	Monroe St	64.0									across from 1429, by meter
063	323 N Breese Ter	Monroe St	64.0	<u> </u>		1				1		across from 1429, by path
063	323 N Breese Ter	Monroe St	128.0									across from 1433
063	323 N Breese Ter	University Ave	48.0					<u> </u>	1			UW, by Engineering Centers Blgd, Terrace
063	323 N Breese Ter	Monroe St		111.9				<u> </u>				@dw
063	323 N Breese Ter	University Ave	18.0				1	<u> </u>	1			UW, by Engineering Centers Bldg, terrace
063	323 N Breese Ter	Monroe St	56.0									west of dw, across from fire station
063	323 N Breese Ter	University Ave	80.0									UW, by Engineering Materials Bld, terrace by bus shelter
063	323 N Breese Ter	University Ave	48.0		<u> </u>				1			UW, by Engineering Centers Bldg
063	323 N Breese Ter	University Ave	200.0				1	<u> </u>				UW, by Engineering Centers Bldg
063	323 N Breese Ter	University Ave	30.0					<u> </u>				UW, by Engineering Centers Bldg, by bus shelter
063	323 N Breese Ter	Monroe St		60.0		1		<u> </u>		1		across from field house, median island by Regent St, handhole
063	323 N Breese Ter	Monroe St	64.0									east of dw, across from firestation
063	38 N Breese Ter	N Breese Ter	64.0						1			brick pavers @ bow & terrace
063	42 N Breese Ter	N Breese Ter	26.7									
063	46 N Breese Ter	N Breese Ter	117.3							1		
063	1601 Chadbourne Ave	N Breese Ter		30.0							8	ramp
063	1605 Chadbourne Ave	Chadbourne Ave	64.0									
063	1618 Chadbourne Ave	Chadbourne Ave	26.7									
063	1716 Chadbourne Ave	Chadbourne Ave	32.0									@dw
063	1716 Chadbourne Ave	Chadbourne Ave	26.7									
063	1722 Chadbourne Ave	Chadbourne Ave	26.7									
063	1725 Chadbourne Ave	N Spooner St	16.0									pl@11 Spooner, 2 stones total
063	1806 Chadbourne Ave	Chadbourne Ave	85.3									<u>1</u> stone @dw
063	1810 Chadbourne Ave	Chadbourne Ave	26.7									@dw
063	1814 Chadbourne Ave	Chadbourne Ave	10.7									pl@1818, 1 stone total
063	1814 Chadbourne Ave	Chadbourne Ave	26.7									
063	1818 Chadbourne Ave	Chadbourne Ave	32.0									
063	1818 Chadbourne Ave	Chadbourne Ave	26.7		ļ		<u> </u>	L				pl@1814, 1 stone total
063	1822 Chadbourne Ave	Chadbourne Ave	85.3									
063	1822 Chadbourne Ave	Chadbourne Ave	53.3		L		ļ					
063	1840 Chadbourne Ave	S Roby Rd	32.0		L	ļ	ļ				L	@dw
063	2006 Chadbourne Ave	N Roby Rd	32.0		ļ	ļ	ļ	ļ		ļ	ļ	
063	2006 Chadbourne Ave	Chadbourne Ave	32.0			ļ	 					keystone
063	2011 Chadbourne Ave	Chadbourne Ave	138.6									
063	2015 Chadbourne Ave	Chadbourne Ave	58.6		ļ							
063	2015 Chadbourne Ave	Chadbourne Ave	58.6		ļ	 		<u> </u>				
063	2015 Chadbourne Ave	Chadbourne Ave	26.7		 	<u> </u>	 					@dw
063	2021 Chadbourne Ave	Chadbourne Ave	26.7									
063	2021 Chadbourne Ave	Chadbourne Ave	26.7			1		I	l	1	I	L

[Distric	t 5 Sidewalk	Repairs				
							Contract #86	•				
	Sector Contractor		an an San Andre San S			S. C. Starten	Remove			2.946 (2.466)	W.M.M.	an a
And Andrews			Remove &	Remove &		7" New	Concrete	Bus	Remove &	Adj.	Detectable	
Ward	Address	Frontage	Replace 5"	Service and the service of the servi	Sidewalk		SW &	Pads	Replace	MH	Warning	Comments
			Sidewalk (SF)	Sidewalk (SF)	(SF)	(SF)	Drive (SF)	(SF)	C&G (LF)	(EA)	Field (SF)	
063	2114 Chadbourne Ave	Chadbourne Ave	58.6									@dw
063	2115 Chadbourne Ave	Chadbourne Ave	26.7									
063	2117 Chadbourne Ave	Chadbourne Ave	32.0		1		1	1				
063	2121 Chadbourne Ave	Chadbourne Ave	58.6			1	1			1		private tree
063	2125 Chadbourne Ave	Chadbourne Ave	26.7							1		
063	2126 Chadbourne Ave	Chadbourne Ave	53.3									
063	2131 Chadbourne Ave	Chadbourne Ave	37.3									@dw
063	2131 Chadbourne Ave	Chadbourne Ave	34.6					1		1		
063	2133 Chadbourne Ave	Chadbourne Ave	37.3							· · · · ·		
063	2134 Chadbourne Ave	Chadbourne Ave	58.6	[1	1				· · · · · · · · · · · · · · · · · · ·	
063	2137 Chadbourne Ave	N Allen St		64.0			1	1			8	ramp
063	2137 Chadbourne Ave	N Allen St	26.7					1				
063	2137 Chadbourne Ave	N Allen St	58.6		1	1						
063	2137 Chadbourne Ave	N Allen St	26.7									@dw
063	2138 Chadbourne Ave	N Allen St	32.0							1		
063	2138 Chadbourne Ave	Chadbourne Ave	64.0	1	1	1	1	1		1		brick pavers @bow
063	2138 Chadbourne Ave	Chadbourne Ave	26.7			1	1	1				
063	2002 Chamberlain Ave	Chamberlain Ave	80.0									
063	2002 Chamberlain Ave	Kendall Ave	26.7									pl@2009, 1 stone
063	2014 Chamberlain Ave	Chamberlain Ave	53.3									
063	2021 Chamberlain Ave	Chamberlain Ave	53.3									
063	2024 Chamberlain Ave	Chamberlain Ave	26.7									@dw
063	2125 Chamberlain Ave	Bascom Pl	53.3									
063	2138 Chamberlain Ave	N Allen St	26.7									
063	401 Chamberlain Ave	Chamberlain Ave	53.3					L				
063	401 Chamberlain Ave	University Ave		80.0							8	2 ramps together
063	401 Chamberlain Ave	University Ave		35.0	ļ			ļ			8	2 ramps together
063	401 Chamberlain Ave	Chamberlain Ave	21.3									pl@413, 1 stone total
063	402 Chamberlain Ave	Chamberlain Ave	26.7			-						
063	402 Chamberlain Ave	Chamberlain Ave		26.7						<u> </u>		7"@dw
063	402 Chamberlain Ave	Chamberlain Ave	26.7							ļ		
063	402 Chamberlain Ave	University Ave	26.7									
063	412 Chamberlain Ave	Chamberlain Ave	26.7									
063	413 Chamberlain Ave 413 Chamberlain Ave	Chamberlain Ave Chamberlain Ave	80.0									pl@401, 1 stone total
063	110 Ely Pl	Ely Pl	32.0									steep terrace w/ retaining wall
063	110 Ely Pl	Ely Pl	16.0									pl@115, 2 stones total
063	113 Ely Pl	Ely Pl	32.0				1					prestures total
063	113 Ely Pl	Ely Pl	32.0									
063	115 Ely Pl	Ely Pl	48.0	<u> </u>								pl@113, 2 stones total
063	115 Ely Pl	N Prospect Ave	53.3		1	1	<u> </u>					programmy in dedition to built
063	120 Ely Pl	Ely Pl	58.6			1						steep terrace
063	120 Ely Pl	Ely Pl	143.9		1	1	1	1				steep terrace
063	120 Ely Pl	Ely Pl	223.9			1	1	1				steep terrace
063	120 Ely Pl	Ely Pl	58.6		1	1	1	1				steep terrace
063	202 Forest St	Forest St		35.0	1	1	1	1				7", top of ramp
063	202 Forest St	Chamberlain Ave		35.0	1	1	1				8	ramp
063	207 Forest St	Chamberlain Ave	26.7		1	1	1		İ			
063	207 Forest St	Forest St	26.7	1	1	1	1	1	1			

-

~

Ward Address Frontage Replace 5" Replace 7" Sidewalk Sidewalk Sidewalk Sidewalk Sidewalk	Remove & Adj. Petectable Detectable Comments C&G (LF) (EA) Field (SF) Comments Image: I
Ward Address Frontage Remove & Remove & S* New of YNew Sidewalk (SF) Concrete SW & Stewalk (SF) Bus Stewalk (SF) Sidewalk (Replace C&G (LF) MH (EA) Warning Field (SF) Comments Image: Second
Ward Address Frontage Replace 5" Replace 7" Sidewalk (SF) Sid	Replace C&G (LF) MH (EA) Warning Field (SF) Comments Image: Second
Sidewalk (SF) Sidewalk (SF) (SF) SW & Drive (SF) (SF) SW & Drive (SF) (SF) C& 063 215 Forest St Kendall Ave 53.3	C&G (LF) (EA) Field (SF) @dw Sw to make ramps legal % sw to make ramps legal Sw to make ramps legal Sw to make ramps legal
OG3 210 Forest St Forest St 26.7 210 Forest St 063 215 Forest St Kendall Ave 53.3 215 063 301 Forest St Forest St 26.7 26.7 063 301 Forest St Kendall Ave 53.3 26.7 063 301 Forest St Forest St 26.7 26.7 063 308 Forest St Forest St 32.0 26.7 063 1606 Hoyt St Hoyt St 85.3 26.7 063 1605 Hoyt St Hoyt St 85.3 26.7 063 1615 Hoyt St Hoyt St 138.6 26.7 063 1710 Hoyt St Hoyt St 26.7 26.7 063 1710 Hoyt St Hoyt St 32.0 26.7 063 1710 Hoyt St Hoyt St 32.0 26.7 063 1726 Hoyt St Hoyt St 32.0 26.7 063 1726 Hoyt St Hoyt St 32.0 26.7 063 1726 Hoyt St	@dw @sphalt@dw
063 215 Forest St Kendall Ave 53.3	@dw @dw @dw pl@128 Lathrop, 1 stone total asphalt@dw sw to make ramps legal 8 sw to make ramps legal sw to make ramps legal
063 301 Forest St Forest St 26.7 063 301 Forest St Kendall Ave 53.3	@dw @dw @dw pl@128 Lathrop, 1 stone total asphalt@dw sw to make ramps legal 8 sw to make ramps legal sw to make ramps legal
063 301 Forest St Kendall Ave 53.3	@dw pl@128 Lathrop, 1 stone total asphalt@dw sw to make ramps legal 8 ramp sw to make ramps legal
063 308 Forest St Forest St 32.0	@dw pl@128 Lathrop, 1 stone total asphalt@dw sw to make ramps legal 8 ramp sw to make ramps legal
063 1606 Hoyt St Hoyt St 70.2	@dw pl@128 Lathrop, 1 stone total asphalt@dw sw to make ramps legal 8 ramp sw to make ramps legal
063 1608 Hoyt St Hoyt St 85.3	@dw pl@128 Lathrop, 1 stone total asphalt@dw sw to make ramps legal 8 ramp sw to make ramps legal
063 1615 Hoyt St Hoyt St 32.0 1 063 1615 Hoyt St Hoyt St 138.6 1 1 063 1710 Hoyt St Hoyt St 16.0 1 1 063 1710 Hoyt St Hoyt St 26.7 1 1 1 063 1718 Hoyt St Hoyt St 32.0 1 1 1 063 1718 Hoyt St Hoyt St 32.0 1 1 1 1 063 1726 Hoyt St Hoyt St 32.0 1	@dw pl@128 Lathrop, 1 stone total asphalt@dw sw to make ramps legal 8 ramp sw to make ramps legal
063 1615 Hoyt St Hoyt St 138.6	pi@128 Lathrop, 1 stone total asphalt@dw sw to make ramps legal 8 ramp sw to make ramps legal
063 1710 Hoyt St Hoyt St 16.0	asphalt@dw sw to make ramps legal 8 ramp sw to make ramps legal 9
063 1710 Hoyt St Hoyt St 26.7 063 1718 Hoyt St Hoyt St 32.0 063 1726 Hoyt St Hoyt St 106.6 063 1726 Hoyt St Hoyt St 106.6 063 1726 Hoyt St Hoyt St 40.0 063 1726 Hoyt St Hoyt St 40.0 063 1726 Hoyt St N Spooner St 40.0 063 1726 Hoyt St N Spooner St 48.0 063 1710 Kendall Ave Kendall Ave 26.7 063 1711 Kendall Ave Kendall Ave 26.7 063 1711 Kendall Ave Kendall Ave 26.7 063 1714 Kendall Ave Kendall Ave 26.7 063 1716 Kendall Ave Kendall Ave 26.7 063 1717 Kendall Ave Kendall Ave	asphalt@dw sw to make ramps legal 8 ramp sw to make ramps legal 9
063 1718 Hoyt St 32.0	sw to make ramps legal 8 ramp sw to make ramps legal
063 1726 Hoyt St Hoyt St 106.6	8 ramp sw to make ramps legal
063 1726 Hoyt St Hoyt St 40.0 063 1726 Hoyt St N Spooner St 106.6 </td <td>8 ramp sw to make ramps legal</td>	8 ramp sw to make ramps legal
063 1726 Hoyt St N Spooner St 106.6 Image: Constraint of the system Constraint of the system <thconstraint of="" system<="" th="" the=""> Constraint of the syste</thconstraint>	sw to make ramps legal
063 1726 Hoyt St N Spooner St 48.0 063 1710 Kendall Ave Kendall Ave 26.7	
063 1710 Kendall Ave Kendall Ave 26.7	8 ramp
063 1711 Kendall Ave Kendall Ave 26.7 063 1711 Kendall Ave Kendall Ave 53.3	
063 1711 Kendall Ave Kendall Ave 53.3 063 1716 Kendall Ave Kendall Ave 26.7	
063 1716 Kendall Ave Kendall Ave 26.7 063 1716 Kendall Ave Kendall Ave 26.7	
063 1716 Kendall Ave Kendall Ave 26.7 063 1717 Kendall Ave Kendall Ave 26.7	
063 1717 Kendall Ave Kendall Ave 26.7	
063 1717 Kendall Ave N Prospect Ave 26.7	
063 1802 Kendall Ave N Prospect Ave 26.7 063 1817 Kendall Ave Kendall Ave 53.3	
063 1817 Kendall Ave Kendall Ave 53.3	
063 1904 Kendali Ave Princeton Ave 26.7	
063 1904 Kendall Ave Princeton Ave 26.7	
	/"@dw
063 1913 Kendall Ave Kendall Ave 26.7 063 1925 Kendall Ave Chamberlain Ave 26.7	
063 1925 Kendall Ave Chamberlain Ave 26.7	
063 1938 Kendall Ave Kendall Ave 26.7 063 1938 Kendall Ave Kendall Ave 26.7	keystone
	pl@2002, 1 stone
063 2009 Kendall Ave Kendall Ave 26.7 063 2009 Kendall Ave Kendall Ave 26.7	
063 2009 Kendali Ave Kendali Ave 26.7 063 2022 Kendali Ave Kendali Ave 26.7	
063 2024 Kendall Ave Kendall Ave 26.7 063 2024 Kendall Ave Kendall Ave 26.7	
063 2024 Kendali Ave Kendali Ave 26.7 063 2102 Kendali Ave Forest St 53.3	
063 2102 Kendali Ave Forest St 53.3 063 2102 Kendali Ave Kendali Ave 186.6	
063 2122 Kendall Ave Kendall Ave 26.7 063 2128 Kendall Ave Kendall Ave 26.7	
063 2128 Kendali Ave Kendali Ave 25.7 063 2140 Kendali Ave 35.0 35.0	8 ramp
063 2140 Kendali Ave Kendali Ave 55.0 063 2140 Kendali Ave N Allen St 49.0	8 ramp
063 101 Lathrop St Lathrop St 16.0	
063 101 Latinop St Latinop St 16.0	I IDI/W IUS, WOW, 2 STORES TOTAL
063 104 Lathrop St Van mee Ave 58.0 063 104 Lathrop St Lathrop St 26.7	pi@105, @dw, 2 stones total
O63 104 Lathrop St Zorr 063 104 Lathrop St Van Hise Ave 32.0	pi@ubs, @dw, 2 stones total
063 104 Lathrop St Lathrop St 170.6	pi@ubs, @dw, 2 stones total

	District 5 Sidewalk Repairs											
		tak a ta ta ta ta	and the second second second			c	ontract #863	2				
			Remove &	Remove &	5" New	7" New	Remove	Bus	Remove &	Adj.	Detectable	
Ward	Address	Frontage	Replace 5"	Replace 7"	Sidewalk	Sidewalk	Concrete	Pads	Replace	MH	Warning	Comments
		in the second	Sidewalk (SF)			(SF)	SW &	(SF)	C&G (LF)	(EA)	Field (SF)	Comments
							Drive (SF)		All and a street		e Mesine e	
063	105 Lathrop St	Lathrop St	42.6									pl@101, @dw, 2 stones total
063	116 Lathrop St	Hoyt St	26.7									@dw
063	12 Lathrop St	Chadbourne Ave	32.0									
063	128 Lathrop St	Hoyt St	21.3									pl@1710 Hoyt, 1 stone total
063	128 Lathrop St	Lathrop St	111.9									
063	129 Lathrop St	Lathrop St		32.0								@dw
063	130 Lathrop St	Lathrop St	26.7									asphalt@dw
063	130 Lathrop St	Lathrop St	53.3									
063	131 Lathrop St	Lathrop St		32.0								@dw
063	131 Lathrop St	Lathrop St	32.0									asphalt@dw
063	138 Lathrop St	Lathrop St	80.0									
063	14 Lathrop St	Lathrop St		56.0							8	
	14 Lathrop St	Lathrop St	26.7									sw to lower ramps
063	14 Lathrop St	Chadbourne Ave		56.0							8	
063	14 Lathrop St	Lathrop St	58.6									sw to lower ramp, includes keystone
063	14 Lathrop St	Lathrop St	26.7									
063	201 Lathrop St	Lathrop St	80.0									pavers behind sw
063	201 Lathrop St	Lathrop St		25.0					12		8	7" - no ramp- has full curb head -put in new ramp?
063	201 Lathrop St	Summit Ave		48.0							8	ramp
063	21 Lathrop St	Lathrop St	58.6									
063	21 Lathrop St	Lathrop St	170.6									1/2 stone @dw
·	219 Lathrop St	Lathrop St	40.0									@public cut thru path
	219 Lathrop St	Lathrop St	20.0									@public cut thru path
	219 Lathrop St	Lathrop St	26.7									@dw
	28 Lathrop St	Lathrop St	32.0		ļ							
	30 Lathrop St	Lathrop St	32.0									
	302 Lathrop St	Lathrop St	26.7									
063	302 Lathrop St	Lathrop St	53.3		<u> </u>							
L	302 Lathrop St	Kendall Ave	26.7									
063	306 Lathrop St 324 Lathrop St	Lathrop St University Ave	80.0 26.7									parking lot
-	37 Lathrop St	Lathrop St	16.0									asphalt@dw, pi@43, 3 stones total,
	43 Lathrop St	Lathrop St	10.0	84.0							8	ramp
	43 Lathrop St	Lathrop St	80.0	04.0							<u> </u>	asphalt@dw, pl@37, 3 stones total,
063	7 Lathrop St	Lathrop St	143.9									pl@9, 6 stones total
	9 Lathrop St	Lathrop St	32.0									pl@7, asphalt@dw, 6 stones total
063	1429 Monroe St	N Randall Ave	32.0									lot 16, UW parking lot
063	1429 Monroe St	Monroe St	36.0			1				<u> </u>		terrace section abuts apron
063	1429 Monroe St	Monroe St	58.6			1						by main office
063	1429 Monroe St	Monroe St		32.0	1							asphalt@dw
063	1429 Monroe St	N Randall Ave	85.3									Lot 16, UW parking lot
063	1429 Monroe St	Monroe St		143.9								pl@1435, 7 stones total, asphalt@dw, 1433 monroe address
063	1429 Monroe St	Monroe St	32.0									1433 Monroe address
063	1429 Monroe St	Monroe St	26.7									1433 Monroe address
063	1435 Monroe St	Monroe St		117.3								asphalt@dw, UW credit union,
063	1435 Monroe St	Monroe St	32.0									UW Credit Union, brick pavers @bow
063	1435 Monroe St	Monroe St	53.3									pl@1433, next to dw, 7 stones total
063	1437 Monroe St	Monroe St	26.7									madison south rotary park, west of Fire Station driveway
063	1437 Monroe St	Monroe St	90.6		l	l						madison south rotary park, west of Fire Station

							t 5 Sidewalk	-				
- mount situation	and a second	entral contrast contributions the Academic sector 1	mar data na sata adaranan	an 17 dae and 17 - An tarana an	avortik namtor Krank a	C	ontract #863	32	and the second second second		and the second second second	
		All the second second	Remove &	Remove &	5" New	7" New	Remove	Bus	Remove &	Adj.	Detectable	
Ward	Address	Frontage	Replace 5"	Replace 7"	Sidewalk	Sidewalk	Concrete	Pads	Replace	MH	Warning	Comments
			Sidewalk (SF)			(SF)	SW &	(SF)	C&G (LF)	(EA)	Field (SF)	
063	402 Paunack Pl	University Ave					Drive (SF)		Charlend Society			
	402 Paunack Pl		186.6				<u> </u>					
063		Paunack Pl	26.7			ļ	<u> </u>	<u> </u>	l			
063	406 Paunack Pl	Paunack Pl	53.3			ļ		<u> </u>		<u> </u>		
063	411 Paunack Pl	Paunack Pl		80.0	ļ			<u> </u>				7"@dw
063	411 Paunack Pl	Paunack Pl	80.0			<u> </u>						
063	411 Paunack Pl	Paunack Pl	26.7					┣	<u> </u>	<u> </u>		
063	411 Paunack Pl	Paunack Pl	100.0							L		
063	411 Paunack Pl	Paunack Pl	53.3									
063	416 Paunack Pl	Paunack Pl		30.0								7"@dw
063	205 Princeton Ave	Princeton Ave		70.0					L		8	ramp
063	205 Princeton Ave	S Prospect Ave		80.0			1				8	ramp
063	205 Princeton Ave	N Prospect Ave	26.7									
063	222 Princeton Ave	Princeton Ave	26.7					L				@dw
063	303 Princeton Ave	Princeton Ave		30.0							0	top of ramp
063	1 N Prospect Ave	Regent St						70.0				(05-14) N side of Regent St, E of N Prospect Ave. Bus pad only (approx. 7'x10').
063	101 N Prospect Ave	Van Hise Ave	26.7									
063	106 N Prospect Ave	N Prospect Ave	32.0									
063	130 N Prospect Ave	N Prospect Ave	32.0									
063	130 N Prospect Ave	N Prospect Ave	32.0									asphalt@dw
063	130 N Prospect Ave	N Prospect Ave	32.0									next to drive
063	130 N Prospect Ave	N Prospect Ave	32.0									by walkway & tree
063	130 N Prospect Ave	Forest St	85.3									private tree
063	130 N Prospect Ave	Forest St	26.7					L				by gate & dw
063	130 N Prospect Ave	Forest St	32.0					<u> </u>				
063	130 N Prospect Ave	N Prospect Ave	58.6							<u> </u>		
063	133 N Prospect Ave	N Prospect Ave	85.3									
063	137 N Prospect Ave	N Prospect Ave	58.6		ļ		ļ			ļ	<u> </u>	steep terrace
063	14 N Prospect Ave	N Prospect Ave	64.0									brick pavers @bow & terrace
063	14 N Prospect Ave	Chadbourne Ave	32.0	- 19 19 19 								@dw, brick paver apron
063	140 N Prospect Ave	N Prospect Ave	32.0		ļ		ļ					@dw
063	140 N Prospect Ave	N Prospect Ave	26.7		<u> </u>					L		
063	146 N Prospect Ave	N Prospect Ave	34.6			<u> </u>		┣───				brick paver @bow
063	15 N Prospect Ave	Chadbourne Ave	26.7		·			<u> </u>				@dw
063	166 N Prospect Ave	Arlington Pl	26.7			<u> </u>		├──		———		
063	167 N Prospect Ave 168 N Prospect Ave	N Prospect Ave	53.3 26.7			<u> </u>						
063	168 N Prospect Ave	S Spooner St	80.0					<u> </u>		<u> </u>		
063	200 N Prospect Ave	N Prospect Ave	26.7							<u> </u>		@dw
063	200 N Prospect Ave	N Prospect Ave	26.7					<u> </u>	<u>├</u>			<u>@uw</u>
063	205 N Prospect Ave	N Prospect Ave	26.7				-					@dw
063	211 N Prospect Ave	N Prospect Ave	53.3									
	220 N Prospect Ave	Kendall Ave	26.7			<u> </u>		├───				
063	306 N Prospect Ave	N Prospect Ave	26.7			<u> </u>		<u> </u>				pl@310, 1 stone
063	310 N Prospect Ave	N Prospect Ave	10.7									pl@306, 1 stone
063	310 N Prospect Ave	N Prospect Ave	26.7		<u> </u>	<u> </u>		<u> </u>				[pi@500, 1 300iii
063	8 N Prospect Ave	N Prospect Ave	85.3									
063	8 N Prospect Ave	N Prospect Ave		30.0	1						8	ramp
	8 N Prospect Ave	Regent St		30.0		<u> </u>					8	ramp

						District	5 Sidewalk	Repairs				
						c	ontract #863	2				
		e we that it is in the second second	strain that and				Remove			t Alexandre	al mar e i d	
Ward	Address	Frontage	Remove & Replace 5"	Remove & Replace 7"	5" New Sidewalk	7" New Sidewalk	Concrete	Bus Pads	Remove & Replace	MH	Detectable Warning	Comments
a vvalu	Audress	riolitage	[[] [] [] [] [] [] [] [] [] [] [] [] []	Sidewalk (SF)		(SF)	SW &	(SF)	C&G (LF)	(EA)	Field (SF)	Connents
	因而是認識的認識的認識的				1993 and an		Drive (SF)	line armade	Electron A		the second	2018年1月1日日本市场主义を認知を含むためになったためのは
063	320 N Randall Ave	N Randall Ave	35.0							ļ		
063	320 N Randall Ave	N Randall Ave	70.0									terrace, power pole within
063	320 N Randall Ave	N Randall Ave	64.0									pl@1403 University, 2 stones total, mainline & terrace
063	320 N Randall Ave	N Randall Ave	27.0								l	
063	320 N Randall Ave	N Randall Ave	77.5									Install tree grate and frame (4'x8'). Existing sign in concrete terrace will need to be relocated.
063	1402 Regent St	Regent St	26.7							1	1	next to dw, across from Madison St
063	1402 Regent St	Regent St		32.0								@dw, gas valve in section, east of Madison St
063	1402 Regent St	Regent St	37.3									@ main entrance
063	1402 Regent St	Regent St	32.0									parking lot frontage, brick paver terrace
063	1402 Regent St	Regent St		85.3								@dw, across from Madison St intersection
063	1402 Regent St	Regent St	32.0									closest to Randali
063	1402 Regent St	Regent St	32.0									parking lot frontage, west of Madison St, paver terrace
063	1612 Regent St	Regent St	58.6									
063	1614 Regent St	Lathrop St	26.7									
063	1706 Regent St	Regent St	21.3									pl@1708, 1 stone total
063	1706 Regent St	Regent St	80.0									
063	1708 Regent St	Regent St	16.0								1	pl@1706, 1 stone total
063	1708 Regent St	Regent St	85.3									
063	1724 Regent St	Regent St	32.0				1					@asphalt driveway
063	1802 Regent St	Chadbourne Ave		32.0								7"@dw, asphalt@bow
063	1802 Regent St	Regent St	26.7									near Spooner intersection
063	1802 Regent St	Regent St	32.0									by main entrance, asphalt@ fow&bow
063	1802 Regent St	Regent St	58.6									by fire hydrant, asphalt terrace
063	1802 Regent St	N Spooner St			24.0							waterway by parking lot, near Chadbourne
063	1802 Regent St	N Spooner St	26.7									asphalt @bow, near Chadbourne
063	1802 Regent St	Regent St	20.0									terrace between ramp
063	1802 Regent St	N Spooner St	37.3									by speed hump
063	1810 Regent St	Regent St	26.7									Randall School playground, gas valve in section, by Roby Rd
063	1810 Regent St	N Roby Rd		70.0					10		8	Randall School playground, Ramp, +10' curb
063	1910 Regent St	Regent St	32.0									@dw
063	1922 Regent St	Regent St	85.3									private tree
063	1930 Regent St	Regent St	58.6									
063	2126 Regent St	Regent St	34.6							L		@dw
063	10 N Roby Rd	N Roby Rd	32.0								<u> </u>	retaining wall overhangs on sw
063	101 N Roby Rd	N Roby Rd	58.6							1		
063	102 N Roby Rd	Van Hise Ave	26.7									
063	102 N Roby Rd	Van Hise Ave	32.0				I					
063	102 N Roby Rd	N Roby Rd	-	24.0			I			l		top of ramp
063	102 N Roby Rd	N Roby Rd	32.0									
063	102 N Roby Rd	N Roby Rd	32.0							<u> </u>	+	
063	111 N Roby Rd	N Roby Rd	32.0									
063	112 N Roby Rd	N Roby Rd	85.3							 	+	
063	112 N Roby Rd	N Roby Rd	58.6									
063	2 N Roby Rd	N Roby Rd	32.0									
063	2 N Roby Rd	N Roby Rd	32.0								+	
063	2 N Roby Rd 40 N Roby Rd	N Roby Rd N Roby Rd	32.0				<u> </u>				<u> </u>	
063		Van Hise Ave		72.0						-	8	ramp
003	41 N Roby Rd	Vall nise Ave		12.0	l	L	L	L	L	1	°	panp

	District 5 Sidewalk Repairs Contract #8632											
		a an		i di ingi			Remove			(Else)	Statistic (1)	
			Remove &	Remove &	5" New	7" New	Concrete	Bus	Remove &	Siller Land.	Detectable	
Ward	Address	Frontage	Replace 5"	Replace 7"	Sidewalk	Sidewalk	SW &	Pads	Replace	MH	Warning	Comments
			Sidewalk (SF)	Sidewalk (SF)	(SF)	(SF)	Drive (SF)	(SF)	C&G (LF)	(EA)	Field (SF)	
063	102 N Spooner St	Van Hise Ave	26.7	<u>.</u>					a na a contra a contra a			
063	11 N Spooner St	N Spooner St	53.3							 	l	pl@1725 Chadbourne, 2 stones total
063	115 N Spooner St	Hoyt St		24.0		<u> </u>			7		8	ramp, + 7' curb
063	122 N Spooner St	N Spooner St	117.3					<u> </u>		<u> </u>		2 stones @dw
063	20 N Spooner St	N Spooner St	32.0			<u> </u>		{				keystone/ramp
063	20 N Spooner St	N Spooner St		32.0					11		8	ramp, +11' curb
063	20 N Spooner St	N Spooner St		32.0					10	<u> </u>	8	ramp, +10' curb
063	207 N Spooner St	N Spooner St	80.0	52.0					<u> </u>	<u> </u>		
063	207 N Spooner St	N Spooner St	80.0									
063	211 N Spooner St	N Spooner St	106.6			<u> </u>						
063	29 N Spooner St	N Spooner St	42.6			<u> </u>				<u> </u>		pl@1727 Van Hise, 2 stones total
063	44 N Spooner St	N Spooner St	53.3									
063	1615 Summit Ave	Lathrop St	32.0					<u> </u>		<u> </u>		keystone
063	1707 Summit Ave	Lathrop St	117.3	· · · · · · · · · · · · · · · · · · ·		<u> </u>		<u> </u>		<u> </u>		
063	1708 Summit Ave	Summit Ave	32.0									private terrace steps
063	1711 Summit Ave	Summit Ave	32.0							<u> </u>		
063	1722 Summit Ave	Summit Ave	32.0				<u> </u>			<u> </u>		
063	1723 Summit Ave	Summit Ave	26.7		1							
063	1727 Summit Ave	Summit Ave	58.6						1	<u> </u>		
063	1727 Summit Ave	Summit Ave		64.0		l			12		8	ramp, + 12' curb
063	1809 Summit Ave	Summit Ave	32.0									@dw
063	1811 Summit Ave	Summit Ave	32.0							1		@dw
063	1820 Summit Ave	Summit Ave	85.3							<u> </u>		steep terrace w/ retaining wall
063	1827 Summit Ave	Summit Ave	58.6									
063	1836 Summit Ave	Summit Ave	58.6									steep terrace w/ retaining wall
063	1850 Summit Ave	Summit Ave	58.6									up to steps in terrace
063	1403 University Ave	Campus Dr										South side of triangle island area, west of Lorch Ct, near ramp/crosswalk
	1405 Oniversity Ave								12			that crosses Campus Dr.
063	1403 University Ave	Lorch Ct	53.3									Island next to Lorch Ct
063	1403 University Ave	N Randall Ave	64.0					L		L		pl@320 N Randall, 2 stones total, mainline & terrace
063	1403 University Ave	N Randall Ave	88.2									Install tree grate and frame (4'x8'). Existing sign in concrete terrace will
										<u> </u>		need to be relocated.
063	1403 University Ave	N Randall Ave	88.8									Install tree grate and frame (4'x8'). Existing sign in concrete terrace will
L						<u> </u>		<u> </u>		<u> </u>		need to be relocated.
063	1403 University Ave	N Randall Ave	22.7		ļ					<u> </u>	ļ	Section between asphalt patch site and old tree opening site.
063	1403 University Ave	N Randall Ave	40.0			<u> </u>		<u> </u>		┣──		old Utility patch (asphalt)
063	1403 University Ave	Lorch Ct	53.3									Island next to Lorch Ct
063	1403 University Ave	University Ave		27.0					33	<u> </u>	8	North side of triangle island area, west of Lorch Ct, bottom of ramp, also curb thru ramp, reset pavers (approx. 35 SF).
063	1403 University Ave	University Ave	36.0				ļ			ļ		
063	1403 University Ave	Campus Dr	36.0			<u> </u>			L	<u> </u>		Electric HH box within
063	1403 University Ave	Lorch Ct	36.0			├──	ļ	<u> </u>		┣───		
063	1453 University Ave	Campus Dr	53.3		 							next to Railroad tracks
063	1453 University Ave	Campus Dr	53.3			<u> </u>		<u> </u>		<u> </u>		next to Railroad tracks
063	1453 University Ave	Campus Dr	26.7				-	<u> </u>				next to Railroad tracks
063	1453 University Ave	Campus Dr	26.7							<u> </u>	ļ	next to Railroad tracks
063	1453 University Ave	Campus Dr	53.3							<u> </u>		next to Railroad tracks
063	1453 University Ave	Campus Dr	26.7	96.0						<u> </u>	16	next to Railroad tracks
063	1552 University Ave	University Ave		90.0	1			L	L	L	1 TD	ramp

	District 5 Sidewalk Repairs											
			Remove &	Remove &	5" New	7" New	Remove	Bus	Remove &	Adj.	Detectable	
Ward	Address	Frontage	Replace 5"	Replace 7"	Sidewalk	Sidewalk	Concrete SW &	Pads	Replace	MH	Warning	Comments
			Sidewalk (SF)	Sidewalk (SF)	(SF)	(SF)	Drive (SF)	(SF)	C&G (LF)	(EA)	Field (SF)	
063	1552 University Ave	University Ave	30.0									around light pole @ Campus Dr
063	1609 University Ave	University Ave	26.7									
063	1609 University Ave	N Breese Ter	5.3									pl@314 N Breese, 1 stone
063	1609 University Ave	N Breese Ter	106.6									terrace
063	1609 University Ave	N Breese Ter	106.6									terrace
063	1609 University Ave	N Breese Ter	32.0							1		
063	1609 University Ave	N Breese Ter	26.7							1		
063	1609 University Ave	N Breese Ter	133.3									terrace
063	1609 University Ave	Lathrop St	6.0									border of electric box @public cut thru path
063	1609 University Ave	N Breese Ter	32.0							1		
063	1609 University Ave	Lathrop St		26.7								7"@dw
063	1609 University Ave	N Breese Ter	26.7									
063	1609 University Ave	Lathrop St		53.3								7"@dw, 2 stones total
063	1610 University Ave	University Ave	26.7							1		
063	1717 University Ave	N Prospect Ave		26.7								parking lot
063	1803 University Ave	University Ave	26.7									
063	1803 University Ave	University Ave		18.0							8	ramp
063	1848 University Ave	University Ave		26.7								7"@dw
063	1848 University Ave	University Ave	26.7									
063	1900 University Ave	University Ave	53.3									
063	1901 University Ave	University Ave	26.7									keystone
063	1901 University Ave	University Ave		12.0								around pole @corner
063	1901 University Ave	Princeton Ave	26.7									
063	1901 University Ave	Princeton Ave	26.7							ļ		
063	1932 University Ave	University Ave	26.7							ļ		
	1939 University Ave	Chamberlain Ave	32.0							ļ		
063	2001 University Ave	Chamberlain Ave	26.7									
	2020 University Ave	University Ave	+	53.3								7"@dw
	2020 University Ave	University Ave	26.7		ļ	ļ	ļ					
	2021 University Ave	University Ave	26.7									pl@2025, 1 stone total, @dw
	2025 University Ave	University Ave	16.0		 				10			pl@2021, 1 stone total, @dw
	2102 University Ave	University Ave		49.0 32.0					10		8	ramp, +curb-10'
	2102 University Ave 2109 University Ave	University Ave University Ave	26.7	52.0								/ @GW
063	2109 University Ave	University Ave	53.3	<u> </u>								
	2110 University Ave	University Ave	33.3	80.0				<u> </u>				7"@dw
	2111 University Ave	University Ave		133.3						 		7"@dw
	2120 University Ave	University Ave	-	26.7				<u> </u>				7"@dw
	2120 University Ave	University Ave	80.0			<u> </u>		<u> </u>		<u> </u>		
	2130 University Ave	University Ave		53.3			 			<u> </u>		7"@dw
	2130 University Ave	University Ave	1	80.0						<u> </u>		7"@dw
063	2130 University Ave	University Ave		28.0							8	ramp
	2202 University Ave	University Ave		32.0	1	1			1			Mister Carwash - 7"@dw
	2202 University Ave	University Ave	26.7		1	1						Mister Carwash
	2216 University Ave	University Ave		26.7	1	T						7"@dw
	2216 University Ave	Walnut St	26.7									terrace
	2216 University Ave	Wainut St	15.0									terrace
063	2216 University Ave	Walnut St	26.7									mainline SW
063	2216 University Ave	Walnut St	26.7									terrace

	District 5 Sidewalk Repairs Contract #8632											
Ward	Address	Frontage	Remove & Replace 5" Sidewalk (SF)	Remove & Replace 7" Sidewalk (SF)	5" New Sidewalk (SF)	7" New Sidewalk (SF)	Remove Concrete SW & Drive (SF)	Bus Pads (SF)	Remove & Replace C&G (LF)	Adj. MH (EA)	Detectable Warning Field (SF)	Comments
063	2216 University Ave	Walnut St	53.3		l -		Drive (SF)			alle and all	and an order constrained	terrace
	2216 University Ave	University Ave		80.0					(1	8	ramp, San MH within
063	2216 University Ave	Walnut St	80.0									next to ramp, City Electric H.H. within
063	2216 University Ave	University Ave	80.0									
063	1716 Van Hise Ave	Van Hise Ave	26.7									
063	1718 Van Hise Ave	Van Hise Ave	58.6			ļ	<u> </u>		ļ			@dw
063	1726 Van Hise Ave						·				<u> </u>	
		Van Hise Ave	32.0		<u> </u>							
063	1727 Van Hise Ave	Van Hise Ave	53.3									
063	1727 Van Hise Ave	N Spooner St	26.7									
063	1727 Van Hise Ave	N Spooner St	21.3									pl@29 Spooner, 2 stones total
063	1728 Van Hise Ave	N Spooner St	58.6									
063	1728 Van Hise Ave	Van Hise Ave	26.7			 	ļ		·		_	
063	1805 Van Hise Ave	Van Hise Ave	32.0									brick pavers @bow
063	1812 Van Hise Ave	Van Hise Ave	26.7		ļ	<u> </u>	ļ				 	
063	1819 Van Hise Ave	Van Hise Ave	26.7		· · · · · · · · · · · · · · · · · · ·							
063	1833 Van Hise Ave	N Roby Rd	58.6									
063	2001 Van Hise Ave	Van Hise Ave	32.0									
063	2010 Van Hise Ave	Van Hise Ave	58.6									
063	2015 Van Hise Ave	Van Hise Ave	32.0 58.6	·				·				
063	2021 Van Hise Ave 2103 Van Hise Ave	Van Hise Ave Van Hise Ave	29.3		<u> </u>							
063	2103 Van Hise Ave		29.3								<u> </u>	
063	2125 Van Hise Ave	Van Hise Ave Van Hise Ave	32.0								<u> </u>	retaining wall @bow
063	2136 Van Hise Ave	N Allen St	138.6			<u>}</u>					<u> </u>	
063	120 S Allen St	S Allen St	111.9		·							
064	120 S Allen St	S Allen St	26.7									
064	16 S Allen St	S Allen St	53.3									@dw
064	202 S Allen St	S Allen St	26.7									
064	204 S Allen St	S Allen St	16.0								h	pl@206, 1 stone total
064	204 S Allen St	S Allen St	58.6									
064	206 S Allen St	S Allen St	21.3								<u></u>	pl@204, 1 stone total
064	207 S Allen St	S Allen St	58.6									
064	209 S Allen St	S Allen St	53.3								<u> </u>	
064	211 S Allen St	Commonwealth Ave		42.0							8	ramp
064	211 S Allen St	S Allen St		42.0							8	ramp
064	211 S Allen St	S Allen St	58.6									
064	211 S Allen St	Commonwealth Ave	26.7								[
064	23 S Allen St	Rowley Ave	32.0									
064	23 S Allen St	Rowley Ave	32.0									@dw
	23 S Allen St	S Allen St	32.0									
064	24 S Allen St	S Allen St	85.3									
064	24 S Allen St	S Allen St	26.7									
064	406 S Allen St	Commonwealth Ave	25.0									bike path frontage south of 2239 Commonwealth
064	1901 Commonwealth Ave	Harrison St	26.7									between ramp & path
064	1901 Commonwealth Ave	Harrison St	114.0						_			path towards bridge, city snow route
064	1909 Commonwealth Ave	Commonwealth Ave	53.3									
064	1919 Commonwealth Ave	Commonwealth Ave	53.3			1						pl@1925, 7 stones total, @dw, brick paver apron
064	1919 Commonwealth Ave	Commonwealth Ave	58.6									
064	1924 Commonwealth Ave	Commonwealth Ave	165.2									

	District 5 Sidewalk Repairs Contract #8632											
			Remove &	Remove &	5" New	7" New	Remove Concrete	Bus	Remove &	1. AST 11	Detectable	
Ward	Address	Frontage	Replace 5" Sidewalk (SF)	Replace 7" Sidewalk (SF)	Sidewalk (SF)	Sidewalk (SF)	SW & Drive (SF)	Pads (SF)	Replace C&G (LF)	MH (EA)	Warning Field (SF)	Comments
064	1925 Commonwealth Ave	Commonwealth Ave	159.9	andar a serie bagin di can can di sa				and all there is a s	and a second second second		Contract of the second	pl@1919, 7 stones total
064	1928 Commonwealth Ave	Commonwealth Ave	58.6									
064	1932 Commonwealth Ave	Commonwealth Ave	53.3									step @bow
064	1936 Commonwealth Ave	Commonwealth Ave	26.7									
064	2103 Commonwealth Ave	S Prospect Ave	32.0									@deadend of d/w
064	2103 Commonwealth Ave	S Prospect Ave	48.0						1			@apron to deadend
064	2103 Commonwealth Ave	Commonwealth Ave	80.0									
064	2103 Commonwealth Ave	Commonwealth Ave	53.3						1	<u> </u>		
064	2107 Commonwealth Ave	Commonwealth Ave	58.6									
064	2120 Commonwealth Ave	Commonwealth Ave	111.9									triangle corner, city park
064	2120 Commonwealth Ave	Commonwealth Ave	37.3									pl@2124, 4 stones total
064	2123 Commonwealth Ave	Commonwealth Ave	2.7									pl@2127, 1 stone total
064	2124 Commonwealth Ave	Commonwealth Ave	95.9									pl@2120, 4 stones total
064	2127 Commonwealth Ave	Commonwealth Ave	29.3						<u> </u>			pl@2123, 1 stone total, @dw
064	2128 Commonwealth Ave	Commonwealth Ave	223.9									steps @bow
064	2145 Commonwealth Ave	Commonwealth Ave	42.0				<u> </u>					@ corner abuts sidewalk, retaining wall w/ railing
064	2145 Commonwealth Ave	Commonwealth Ave		64.0		************************					8	ramp
064	2201 Commonwealth Ave	Commonwealth Ave	36.0									behind ramps
064	2201 Commonwealth Ave	Commonwealth Ave		100.0							8	ramp
064	2202 Commonwealth Ave	Commonwealth Ave	32.0				1				-	
064	2202 Commonwealth Ave	Commonwealth Ave	53.3									
064	2202 Commonwealth Ave	Commonwealth Ave		60.0							8	ramp
064	2202 Commonwealth Ave	Eton Rdg		80.0							8	ramp
064	2216 Commonwealth Ave	Commonwealth Ave	26.7									· · · ·
064	2236 Commonwealth Ave	Commonwealth Ave	26.7									
064	2316 Commonwealth Ave	Commonwealth Ave	25.0									bike path frontage, north of 2348, between ramp & asphalt path
064	2204 Eton Rdg	S Allen St		56.0							8	ramp
064	2204 Eton Rdg	S Allen St	26.7									
064	2207 Eton Rdg	Eton Rdg	26.7									
064	2218 Eton Rdg	Eton Rdg	26.7									
064	2218 Eton Rdg	Eton Rdg	32.0									@dw
064	2248 Eton Rdg	Eton Rdg	32.0									keystone
064	2320 Eton Rdg	Eton Rdg	32.0									retaining wall, private walk
064	2320 Eton Rdg	Eton Rdg	58.6							ļ		retaining wall
064	2330 Eton Rdg	Virginia Ter	58.6									
064	2330 Eton Rdg	Virginia Ter	80.0									
064	2330 Eton Rdg	Virginia Ter	26.7									@dw
064	2331 Eton Rdg	Virginia Ter	58.6									
064	2201 Hillington Grn	Hillington Grn	32.0									
064	424 Hillington Way	Hillington Way	143.9									@dw
064	426 Hillington Way	Hillington Way	53.3									@dw, apron sunken
064	426 Hillington Way	Hillington Way	26.7									
064	2116 Hollister Ave	Hollister Ave	12.5									gym, sections @bow
064	2116 Hollister Ave	S Allen St	26.7									
064	2116 Hollister Ave	Hollister Ave	66.6									gym
064	2219 Hollister Ave	Hollister Ave Hollister Ave	32.0 26.7									
064	2222 Hollister Ave 2227 Hollister Ave	Hollister Ave	53.3									la du
064	2227 Hollister Ave	Hollister Ave	21.3									@dw pl@2237, 1 stone total
064	2255 HOUSTER AVE	Indilister Ave	1 21.3						l	I		pie/2257, 1 stone total

						District	5 Sidewalk	Repairs				
	Contract #8632											
an a	c. Altheory and a state of the second se	San San Carling and Carl	ri Santari	n per se de la company de l	gor padig		Remove	137 × 20				An Alder I and the state of the second s
		and the second	Remove &		5" New	7" New	Concrete	Bus	Remove &	Adj.	Detectable	
Ward	Address	Frontage	Replace 5"	Replace 7"	Sidewalk	Sidewalk	SW &	Pads	Replace	MH	Warning	Comments
			Sidewalk (SF)	SIDEWAIK (SF)	(SF)	(SF)	Drive (SF)	(SF)	C&G (LF)	(EA)	Field (SF)	
064	2237 Hollister Ave	Hollister Ave	16.0									pl@2235, 1 stone total
064	2246 Hollister Ave	Hollister Ave	58.6									@dw
064	2314 Hollister Ave	Hollister Ave	26.7				[@dw
064	2318 Hollister Ave	Hollister Ave	58.6									@dw
064	2319 Hollister Ave	Hollister Ave	53.3								T	
064	2323 Hollister Ave	Hollister Ave	26.7								1	
064	2423 Norwood Pl	Norwood Pl	37.3									pl@2431, 4 stones total
064	2431 Norwood Pl	Norwood Pl	90.6									pl@2423, 4 stones total
064	2437 Norwood Pl	Norwood Pl	26.7								1	pl@2441, 2 stones total
064	2437 Norwood Pl	Norwood Pl	26.7					<u> </u>	<u> </u>		1	
064	2441 Norwood Pl	Norwood Pl	37.3								<u> </u>	pl@2437, 2 stones total
064	2505 Norwood Pl	Norwood Pl		20.0							<u> </u>	next to ramp
064	2505 Norwood Pl	Norwood Pl	111.9					<u> </u>			†	
064	2505 Norwood Pl	Hillington Way		70.0					9		8	ramp @corner, +9' curb
064	2505 Norwood Pl	Hillington Way		32.0							8	ramp @end of path
064	2515 Norwood Pl	Norwood Pl	111.9								<u> </u>	water stop adjust
064	6 S Prospect Ave	Regent St	111.9	······································							1	
064	6 S Prospect Ave	S Prospect Ave	26.7									
064	1605 Regent St	Regent St	26.7								1	open lot, east of 1609 regent
064	1617 Regent St	Regent St	122.6									@asphalt dw
064	1715 Regent St	Regent St	32.0									@dw
064	1727 Regent St	Regent St	26.7									pl@1731, 2 stones total
064	1731 Regent St	S Spooner St	32.0									
064	1731 Regent St	S Spooner St	143.9								ļ	pl@ 9 Spooner, 9 stones total
064	1731 Regent St	Regent St	32.0									pl@1727, 2 stones total
064	1815 Regent St	Regent St	32.0									
064	1815 Regent St	Regent St	26.7									@dw
064	1819 Regent St	Regent St	26.7									
064	1833 Regent St	S Roby Rd	85.3	<u> </u>							<u> </u>	
064	1833 Regent St	S Roby Rd	85.3 39.0								<u> </u>	
064	1833 Regent St 1833 Regent St	Regent St Regent St	64.0									terrace section
064	1833 Regent St	Regent St	95.9									in front of main steps
064	1833 Regent St	Regent St	71.5									terrace sections
064	1909 Regent St	Regent St	26.7									
064	1913 Regent St	Regent St	85.3								<u> </u>	
064	1929 Regent St	Regent St	26.7					<u> </u>			<u> </u>	
064	1937 Regent St	Harrison St	85.3								†	@brick paver d/w
064	1937 Regent St	Regent St	26.7									
064	2105 Regent St	Regent St	32.0									@dw
064	2115 Regent St	Regent St	32.0									
064	2141 Regent St	Regent St	37.3									pl@2145, 2 stones total
064	2145 Regent St	N Allen St	24.0									
064	2145 Regent St	Regent St	26.7									pl@2143, 2 stones total, Milios asphalt parking lot @bow
064	2209 Regent St	Regent St	32.0								<u> </u>	
064	2213 Regent St	Regent St	32.0								<u> </u>	
064	2221 Regent St	Regent St	66.0					l				
064	2221 Regent St	Regent St	36.0									
064	2225 Regent St	Regent St	32.0		I						L	@dw

						District	5 Sidewalk	Repairs				
						c	ontract #863	2				
Sugar 63				hig. 7. bisaireona			Remove		ki koven		NAME OF STREET	
			Remove &	Remove &	5" New	7" New	Concrete	Bus	Remove &		Detectable	
Ward	Address	Frontage	Replace 5"	Replace 7"	Sidewalk	Sidewalk	SW &	Pads	Replace	MH	Warning	Comments
			Sidewalk (SF)	Sidewalk (SF)	(SF)	(SF)	Drive (SF)	(SF)	C&G (LF)	(EA)	Field (SF)	
064	2229 Regent St	Regent St	26.7	Alexandra a Charles - Alexandra da da	fendersleit Anlant ant im a					an asilacatin		
064	2259 Regent St	Regent St	26.7									terrace section between ramp & dw
064	2259 Regent St	Regent St	58.6									@dw, steps @bow
064	2259 Regent St	Regent St	32.0									e un, steps e son
064	2261 Regent St	Regent St	85.3									heaved by previous tree
064	2263 Regent St	Regent St	111.9									
064	2263 Regent St	Regent St	26.7				1					@dw
064	2301 Regent St	Vista Rd	26.7									
064	2301 Regent St	Regent St	64.0							<u> </u>		
<u> </u>	-											1.4
064	2305 Regent St	Regent St	170.6	25.0	<u> </u>				10			1 stone @dw
	2305 Regent St	Regent St	22.0	35.0					10			PO request half apron, +10' curb
064	2321 Regent St	Regent St	32.0	60.0				<u> </u>	10			retaining wall & stop @bow
064	2405 Regent St	Virginia Ter	111.0	60.0	<u> </u>				18		8	ramp, +18' curb
064	2405 Regent St	Virginia Ter	111.9									
064	2405 Regent St	Regent St	111.9		<u> </u>							
064	4 S Roby Rd	S Roby Rd	32.0		<u> </u>							@dw
064	1801 Rowley Ave	Rowley Ave	26.7 32.0									
064	1809 Rowley Ave	Rowley Ave										
064	1813 Rowley Ave	Rowley Ave	26.7 26.7									
064	1814 Rowley Ave 1829 Rowley Ave	Rowley Ave Rowley Ave	32.0							<u> </u>		
064		Rowley Ave	32.0									
064	1830 Rowley Ave 1832 Rowley Ave	Rowley Ave	85.3		ł							@dw
064	1832 Rowley Ave	Rowley Ave	26.7									1 stone @dw
064	1834 Rowley Ave	S Roby Rd	58.6									
064	1903 Rowley Ave	Rowley Ave	53.3									
064	1918 Rowley Ave	Rowley Ave	37.3									pl@1924, 4 stones total, retaining wall
064	1924 Rowley Ave	Rowley Ave	90.6									pl@1918, 4 stones total, retaining wall
064	1934 Rowley Ave	Rowley Ave	26.7								·	
064	2100 Rowley Ave	S Prospect Ave	138.6		<u> </u>	 			Í	1		@dw
064	2120 Rowley Ave	Rowley Ave	53.3									
064	2126 Rowley Ave	Rowley Ave	34.6									······································
064	2138 Rowley Ave	Rowley Ave	17.6									pl@2142, 1 stone total
064	2142 Rowley Ave	Rowley Ave	17.1									pl@2138, 1 stone total
064	2201 Rowley Ave	S Allen St	32.0				1					
064	2201 Rowley Ave	S Allen St	58.6									@dw
064	2205 Rowley Ave	Rowley Ave	32.0			1	T			1		
064	2208 Rowley Ave	Rowley Ave	85.3				1		İ			
064	2212 Rowley Ave	Rowley Ave	53.3									· · · · · · · · · · · · · · · · · · ·
064	2215 Rowley Ave	Rowley Ave	5.3			1				1		pl@2217, 1 stone total
064	2217 Rowley Ave	Rowley Ave	26.7							1		pl@2215, 1 stone total
064	2221 Rowley Ave	Rowley Ave	170.6									
064	2224 Rowley Ave	Rowley Ave	26.7									
064	2229 Rowley Ave	Rowley Ave	85.3									
064	2230 Rowley Ave	Rowley Ave	33.0									
064	2233 Rowley Ave	Rowley Ave	32.0									
064	2242 Rowley Ave	Rowley Ave	58.6									
064	2245 Rowley Ave	Rowley Ave	80.0									
064	2247 Rowley Ave	Rowley Ave	32.0									broken private walk abuts s/w

Ē

				en an de la companya de la companya de la companya de la companya de la companya de la companya de la companya			5 Sidewalk ontract #863					
Ward	Address	Frontage	Remove & Replace 5" Sidewalk (SF)	Remove & Replace 7" Sidewalk (SF)	5" New Sidewalk (SF)	7" New Sidewalk (SF)	Remove Concrete SW & Drive (SF)	Bus Pads (SF)	Remove & Replace C&G (LF)	Adj. MH (EA)	Detectable Warning Field (SF)	Comments
064	2248 Rowley Ave	Vista Rd	32.0									
064	2248 Rowley Ave	Vista Rd	111.9			1			1			stone edging
064	2305 Rowley Ave	Rowley Ave	64.0			1						@dw, brick paver pathway
064	2310 Rowley Ave	Rowley Ave	26.7									
064	2313 Rowley Ave	Rowley Ave	10.7									pl@2321, 2 stones total
064	2321 Rowley Ave	Rowley Ave	58.6									pl@2313, 2 stones total
064	2321 Rowley Ave	Rowley Ave	58.6							<u> </u>		
064	2330 Rowley Ave	Rowley Ave	16.0									private terrace walk
064	2330 Rowley Ave	Rowley Ave	85.3						1			
064	2237 Rugby Row	Rugby Row	26.7		<u>}</u>							brick paver edging
064	2241 Rugby Row	Rugby Row	32.0					<u> </u>				brick pavers @bow
064	2247 Rugby Row	Rugby Row	32.0									@dw
064	2248 Rugby Row	Rugby Row	26.7									@dw
064	2311 Rugby Row	Rugby Row	143.9									
064	2321 Rugby Row	Rugby Row	53.3						1.			
064	2321 Rugby Row	Hillington Way	111.9					<u> </u>				
064	2405 Rugby Row	Hillington Way	53.3									
064	4 S Spooner St	S Spooner St	26.7									
064	4 S Spooner St	S Spooner St	64.0									
064	9 S Spooner St	S Spooner St	30.0									
064	9 S Spooner St	S Spooner St					28.0					terrace remove only, restore with restoration
064	9 S Spooner St	S Spooner St	117.3						1	<u> </u>		pl@1731 regent, 9 stones total
064	101 Virginia Ter	Rowley Ave	58.6									
064	110 Virginia Ter	Virginia Ter	26.7									
064	111 Virginia Ter	Virginia Ter	58.6									
064	12 Virginia Ter	Virginia Ter	80.0									
064	12 Virginia Ter	Virginia Ter	10.7									pl@30, 2 stones total
064	175 Virginia Ter	Virginia Ter	138.6									
064	201 Virginia Ter	Virginia Ter	64.0									@dw
064	202 Virginia Ter	Virginia Ter	58.6									
064	206 Virginia Ter	Virginia Ter	85.3									
064	210 Virginia Ter	Virginia Ter	26.7									
064	30 Virginia Ter	Virginia Ter	53.3									pl@30, 2 stones total, @dw
064	306 Virginia Ter	Virginia Ter	32.0		L							
064	306 Virginia Ter	Virginia Ter	53.3		L							@dw
064	315 Virginia Ter	Rugby Row	37.3									
064	315 Virginia Ter	Rugby Row	53.3					<u> </u>	ļ			
064	315 Virginia Ter	Virginia Ter	32.0		Ļ	ļ						
064	316 Virginia Ter	Virginia Ter	149.2		<u> </u>	L						
064	414 Virginia Ter	Virginia Ter	26.7									
064	430 Virginia Ter	Virginia Ter	10.7									pl@434, 1 stone total
064	433 Virginia Ter	Virginia Ter	26.7		ļ			<u> </u>				
064	434 Virginia Ter	Virginia Ter	26.7					<u> </u>				pl@430, 1 stone total
064	436 Virginia Ter	Virginia Ter	26.7		<u> </u>							@dw
064	438 Virginia Ter	Virginia Ter	18.7		l							pi@440, 2 stones total, @shared d/w
064	440 Virginia Ter 452 Virginia Ter	Virginia Ter	29.8 32.0	· · · · ·								pl@438, 2 stones total, @shared d/w
064	452 Virginia Ter 452 Virginia Ter	Virginia Ter Virginia Ter	26.7					<u> </u>				@dw
064	452 Virginia Ter 453 Virginia Ter	Norwood Pl	32.0									(@uw
04	1455 AuBiura Let	INDIWOOD PI	52.0		l	1			I	l		L

.

	<u></u>					District	t 5 Sidewalk	Repairs				
						c	ontract #863	12				
$\sum_{\substack{i=1,\dots,n\\i=1,\dots,i}}^{i_{i}} \frac{d^{i}}{d^{i}} \sum_{\substack{i=1,\dots,n\\i=1,\dots,i}}^{i_{i}} \frac{d^{i}}{d^{i}} \sum_{\substack{i=1,\dots,n\\i=1,\dots,i}}^$			Remove &	Remove &	5" New	7" New	Remove				8.967 July 201 Mar	的基本是由于中心的发展的影响的影响和影响和影响影响的影响。
Ward	Address	Frontono	Replace 5"	Shurt the second second	Sidewalk	Sidewalk	Concrete	Bus	Remove &	The of the second	Detectable	
vvaru	Address	Frontage	Sidewalk (SF)	Replace 7"			SW &	Pads	Replace C&G (LF)	MH (EA)	Warning	Comments
			Sidewalk (SP)	Sidewalk (SP)	्वन	(SF)	Drive (SF)	(SF)	Cau (LF)	(EA)	Field (SF)	
064	453 Virginia Ter	Norwood Pl	111.9									@dw
064	456 Virginia Ter	Virginia Ter	26.7									
064	501 Virginia Ter	Norwood Pl	32.0									
064	501 Virginia Ter	Virginia Ter	32.0									
064	501 Virginia Ter	Norwood Pl	53.3									
064	506 Virginia Ter	Virginia Ter	58.6									next to d/w, brick paver walkway and retaining wall
064	509 Virginia Ter	Virginia Ter	32.0		1							brick paver @bow
064	513 Virginia Ter	Virginia Ter	32.0									south of d/w
064	513 Virginia Ter	Virginia Ter	26.7		1							north of d/w
064	514 Virginia Ter	Virginia Ter	26.7									
064	1 Vista Rd	Regent St	26.7									abuts bus pad
064	10 Vista Rd	Rowley Ave	90.6				1					
064	10 Vista Rd	Vista Rd	32.0		1		+					@dw
064	10 Vista Rd	Rowley Ave	26.7		[
064	310 Vista Rd	Vista Rd	32.0									@dw
064	5 Vista Rd	Vista Rd	32.0									
065	114 N Allen St	N Allen St	26.7				+					
065	116 N Allen St	N Allen St	58.6									
065	202 N Allen St	N Allen St	26.7									
065	208 N Allen St	N Allen St	143.9									
065	212 N Allen St	N Allen St	32.0									
065	26 N Allen St	N Allen St	31.5									2204 Regent St frontage, terrace section next to ramp
065	26 N Allen St	Regent St	80.0									2204 Regent St frontage
065	26 N Allen St	N Allen St	35.0			1						2204 Regent St frontage, terrace section
0.05		N Allen St	80.0									2204 Regent St frontage, terrace section, coordinate with METRO about
065	26 N Allen St	N Allen St	80.0									temp removal of bus shelter prior to replacement
065	26 N Allen St	N Allen St							7			curb section, 20 N Allen frontage
065	30 N Allen St	N Allen St		56.0							8	ramp
065	324 N Allen St	N Allen St	32.0									
065	340 N Allen St	University Ave	20.0									border at back of sidewalk
065	340 N Allen St	N Allen St	58.6									3sq total section
065	340 N Allen St	N Allen St	26.7									down spout drain cut into sidewalk, 3sq total section
065	36 N Allen St	N Allen St	26.7		ļ	 	ļ			 		
065	104 Ash St	Ash St	58.6		<u> </u>	_				 		
065	104 Ash St	Ash St	26.7			ļ	l			 		
065	111 Ash St	Ash St	80.0				<u> </u>					
065	30 Ash St	Ash St	132.0		L							terrace band
065	30 Ash St	Regent St		49.0			<u> </u>		12		8	West High School, curb and ramp
065	30 Ash St	Van Hise Ave	42.0	40.0			l			 		West High School
065	30 Ash St	Van Hise Ave		40.0						<u> </u>	8	West High School, ramp at corner of Van Hise and Ash
065	30 Ash St	Ash St	26.7				<u> </u>					West High School
065	30 Ash St	Ash St	120.0									West High School, terrace sections
065	30 Ash St	Ash St Ash St	56.0									West High School West High School, terrace sections
065	30 Ash St 30 Ash St	Ash St	30.0 175.0				+					West High School, section changes width
065	30 Ash St	Van Hise Ave	60.0									West High School
065	30 Ash St	Regent St	20.0									West High School
065	30 Ash St	Regent St	90.0			<u> </u>						West High School, terrace sections
065	30 Ash St	Regent St	32.0		<u> </u>	<u> </u>						West High School
0		Inegent St	32.0		1	I	1		I	I	l	The second secon

							5 Sidewalk					
						C	ontract #863	32				
			Remove &	Remove &	5" Now	7" New	Remove	Bus	Remove &	Adj.	Detectable	
Ward	Address	Frontage	Replace 5"	Replace 7"	Sidewalk	Sidewalk	Concrete	Pads	Replace	MH	Warning	Comments
Walu	Aduress	riontage					SW &	如此外学——为众问题:	공영양민지는 것 그는 말랐는			comments
			Sidewalk (SF)	Sidewalk (SF)	(SF)	(SF)	Drive (SF)	(SF)	C&G (LF)	(EA)	Field (SF)	
065	30 Ash St	Regent St	180.0									West High School, terrace sections
065	30 Ash St	Regent St		49.0					30		8	West High School, curb and ramp
065	30 Ash St	Regent St	26.7							1		West High School
065	30 Ash St	Regent St			30.0							West High School, old tree opening-Forestry replacing tree or fill in with concrete?
065	30 Ash St	Regent St	53.3		+							West High School
065	30 Ash St	Ash St	72.0									terrace band
065	30 Ash St	Ash St	144.0			1		<u> </u>				terrace band
065	30 Ash St	Ash St	80.0			<u> </u>		<u> </u>		<u> </u>		West High School, section changes width
065	30 Ash St	Highland Ave	30.0					<u> </u>				West High School field frontage
065	30 Ash St		0.0	<u> </u>				┢───	8	 		
005	50 ASII 51	Van Hise Ave	0.0		+				8			West High School, curb section
065	30 Ash St	Regent St			30.0							West High School, old tree opening-Forestry replacing tree or fill in with concrete?
065	30 Ash St	Highland Ave	53.3			ļ		L				West High School field frontage
065	30 Ash St	Highland Ave	120.0	[[[ļ	<u> </u>		West High School field frontage
065	30 Ash St	Highland Ave	90.0		ļ,					L		West High School field frontage
065	30 Ash St	Van Hise Ave	70.0							<u> </u>		West High School, corner at Van Hise and Highland
065	30 Ash St	Van Hise Ave		53.3								West High School, 7" at commercial driveway
065	30 Ash St	Van Hise Ave	80.0					<u> </u>				West High School
065	30 Ash St	Van Hise Ave	350.0		ļ							West High School, terrace sections
065	30 Ash St	Van Hise Ave	80.0		ļ	<u> </u>	ļ	ļ	ļ	ļ		West High School
065	30 Ash St	Van Hise Ave	35.0		ļ	<u> </u>						West High School
065	30 Ash St	Highland Ave	30.0			<u> </u>		<u> </u>		<u> </u>		West High School field frontage
065	9 Ash St	Ash St	0.0			ļ		<u> </u>	7	ļ		curb section
065	9 Ash St	Ash St	26.7			1		<u> </u>		ļ		
065	9 Ash St	Ash St	26.7			<u> </u>		<u> </u>		┣───		keystone
065	9 Ash St	Ash St	80.0	<u> </u>						┝──		
065	2209 Chadbourne Ave	Chadbourne Ave	32.0	ļ						┣──		
065	2215 Chadbourne Ave	Chadbourne Ave	80.0			·				┣──		
065	2219 Chadbourne Ave	Chadbourne Ave	32.0						ļ	<u> </u>		
065 065	2221 Chadbourne Ave 2230 Chadbourne Ave	Chadbourne Ave Chadbourne Ave	26.7					<u> </u>		<u> </u>		at driveway
		Chadbourne Ave	26.7			<u> </u>		<u> </u>		┣───		
065	2230 Chadbourne Ave	Chamberlain Ave	26.7					<u> </u>		<u> </u>	·	······································
065 065	2205 Chamberlain Ave 2210 Chamberlain Ave	Chamberlain Ave	53.3			<u> </u>		┣──		├		at driveway
065	2210 Chamberlain Ave	Elm St	26.7		 	·		<u> </u>		<u> </u>		
065	2211 Chamberlain Ave	Chamberlain Ave	26.7	<u> </u>		<u> </u>		<u> </u>				
065	2216 Chamberlain Ave	Chamberlain Ave	26.7			<u> </u>				<u> </u>		
065	2221 Chamberlain Ave	Elm St	26.7			<u> </u>				<u> </u>	-	Name
065	2222 Chamberlain Ave	Walnut St	80.0			<u> </u>		├──		┢───		
065	2222 Chamberlain Ave	Chamberlain Ave	58.6	<u> </u>	<u> </u>	<u> </u>		<u> </u>	1	├───		
065	2301 Chamberlain Ave	Chamberlain Ave	143.9					<u> </u>		<u> </u>		
065	2303 Chamberlain Ave	Chamberlain Ave	170.6					<u> </u>				
065	2309 Chamberlain Ave	Chamberlain Ave	26.7		1	1				—		
065	2310 Chamberlain Ave	Chamberlain Ave	26.7			1						
065	2322 Chamberlain Ave	Chamberlain Ave	32.0			<u> </u>		<u> </u>	 			at PL 2326, 2sq total
065	2326 Chamberlain Ave	Chestnut St	32.0		ľ			1				
065	2326 Chamberlain Ave	Chestnut St	26.7									
065	2326 Chamberlain Ave	Chamberlain Ave	32.0									at PL 2322, 2sq total

						Distric	5 Sidewalk	Repairs				
						c	ontract #863	32				
		心理的复数形式				711 9	Remove		Nelsen Services y	t de cr	9.467 Fri 19-24	
Ward	Address	Frontage	Remove & Replace 5"	Remove & Replace 7"	5" New Sidewalk	7" New Sidewalk	Concrete	Bus Pads	Remove & Replace	Adj. MH	Detectable Warning	- Comments
vvalu.	Address	Fiomage	Sidewalk (SF)			(SF)	SW &	(SF)	C&G (LF)	(EA)	Field (SF)	comments
			Sidework (Si)			(3.1)	Drive (SF)			(17 7)		
065	2402 Chamberlain Ave	Chestnut St	26.7									
065	2403 Chamberlain Ave	Chamberlain Ave	26.7									
065	2417 Chamberlain Ave	Chamberlain Ave	85.3									
065	2502 Chamberlain Ave	Chamberlain Ave		48.0							8	ramp
065	2502 Chamberlain Ave	Chamberlain Ave	58.6									
065	2512 Chamberlain Ave	Chamberlain Ave	26.7									at driveway
065	2525 Chamberlain Ave	Chamberlain Ave	26.7									
065	2532 Chamberlain Ave	Chamberlain Ave	26.7									
065	2537 Chamberlain Ave	Chamberlain Ave	26.7									
065	2557 Chamberlain Ave	Grand Ave	26.7									
065	2557 Chamberlain Ave	Chamberlain Ave	80.0									
065	2627 Chamberlain Ave	Chamberlain Ave	26.7									
065	2627 Chamberlain Ave	Chamberlain Ave	26.7									
065	2629 Chamberlain Ave	Chamberlain Ave	26.7									at driveway
065	2630 Chamberlain Ave	Chamberlain Ave	32.0									
065	2635 Chamberlain Ave	Chamberlain Ave	26.7									
065	2653 Chamberlain Ave	Farley Ave							10			curb section
065	2653 Chamberlain Ave	Farley Ave	53.3									
065	2653 Chamberlain Ave	Farley Ave	58.6									
065	2701 Chamberlain Ave	Farley Ave	197.2									
065	2701 Chamberlain Ave	Chamberlain Ave	26.7									
065	2702 Chamberlain Ave	Chamberlain Ave	26.7						L			
065	2710 Chamberlain Ave	Chamberlain Ave	16.0						ļ			at PL 2714, 1sq total
065	2714 Chamberlain Ave	Chamberlain Ave	16.0									at PL 2710, 1sq total
065	2718 Chamberlain Ave	Chamberlain Ave	26.7									
065	2725 Chamberlain Ave	Chamberlain Ave	26.7	-								
065	2728 Chamberlain Ave 2730 Chamberlain Ave	Chamberlain Ave Chamberlain Ave	42.6									at driveway, at PL 2730, 9sq total
065	2730 Chamberlain Ave	Chamberlain Ave	213.2									at driveway, at PL 2728, 9sq total at driveway
065	2739 Chamberlain Ave	Chamberlain Ave	26.7									at driveway
065	2741 Chamberlain Ave	Chamberlain Ave	32.0									
065	2751 Chamberlain Ave	Chamberlain Ave	26.7									at driveway
065	2751 Chamberlain Ave	N Franklin Ave	32.0									AT&T manhole in section
065	2758 Chamberlain Ave	Chamberlain Ave			24.0							waterway
065	110 Chestnut St	Chestnut St	32.0									
065	115 Chestnut St	Chestnut St	26.7									1
065	10 Farley Ave	Farley Ave	64.0	······	1	1	1				1	pavers next to sidewalk
065	106 Farley Ave	Farley Ave	85.3									<u> </u>
065	106 Farley Ave	Farley Ave	16.0									at PL 110, 3sq total
065	110 Farley Ave	Farley Ave	106.6									at driveway
065	110 Farley Ave	Farley Ave	80.0									at PL 106, 3sq total
065	317 Farley Ave	Farley Ave	37.3									
065	410 Farley Ave	Farley Ave	58.6									
065	418 Farley Ave	Stevens St	21.3									at PL 2705 Stevens, 1sq total
065	418 Farley Ave	Farley Ave		30.0							8	ramp
065	506 Farley Ave	Farley Ave	53.3									
065	513 Farley Ave	Farley Ave	26.7									at driveway, shared access for multiple apts
065	11 N Franklin Ave	N Franklin Ave	26.7				ļ					
065	117 N Franklin Ave	N Franklin Ave	117.3									

R.

							5 Sidewalk ontract #863	-				
			Remove &	Remove &	5" New	7" New	Remove	Bus	Remove &	Adj.	Detectable	
Ward	Address	Frontage	THE SECOND STREET STREET STREET	Replace 7"	Sidewalk	Sidewalk	Concrete	Pads	Replace	MH	Warning	Comments
			Sidewalk (SF)	Sidewalk (SF)	(SF)	(SF)	SW & Drive (SF)	(SF)	C&G (LF)	(EA)	Field (SF)	
065	127 N Franklin Ave	N Franklin Ave	85.3	anno i san ingi a	and a state of the second	Right Control State and	Shive (Sr)		i filmetin é din octrat a tim	na selene in (sel s	Sendli Car - Marine e	el periodoro como con encontra en la Suddina en la constructiona de la construction de la construction de la co Al periodoro como constructiones de la constructione de la construction de la construction de la construction de
065	129 N Franklin Ave	N Franklin Ave	26.7			<u> </u>			[· · · ·	
065	205 N Franklin Ave	N Franklin Ave	85.3									
065	401 N Franklin Ave	Kendall Ave	21.3									at PL 2750 Kendall, 1sq total
065	417 N Franklin Ave	N Franklin Ave	26.7							<u> </u>		
065	421 N Franklin Ave	N Franklin Ave		42.0						<u> </u>	8	ramp
065	421 N Franklin Ave	Stevens St	143.9	······								
065	501 N Franklin Ave	N Franklin Ave	117.3									
065	509 N Franklin Ave	N Franklin Ave		42.0						<u> </u>	8	ramp
065	509 N Franklin Ave	N Franklin Ave	53.3									
065	513 N Franklin Ave	Lynn Ter	58.6									
065	513 N Franklin Ave	N Franklin Ave	26.7			<u>, , , , , , , , , , , , , , , , , , , </u>						
065	521 N Franklin Ave	N Franklin Ave		60.0							8	ramp
065	237 S Franklin Ave	Speedway Rd	64.0									at PL 3624 Speedway, 5sq total
065	10 Grand Ave	Regent St		36.0							8	ramp in median strip between Regent St and Park Pl
065	10 Grand Ave	Grand Ave		24.0							8	ramp in median strip between Regent St and Park Pl
065	10 Grand Ave	Regent St	26.7									sidewalk in median strip between Regent St and Park Pl
065	10 Grand Ave	Park Pl	26.7									at driveway
065	105 Grand Ave	Grand Ave	32.0							L		West High School athletic field frontage
065	105 Grand Ave	Highland Ave	53.3									West High School athletic field frontage
065	208 Grand Ave	Grand Ave	26.7									
065	220 Grand Ave	Chamberlain Ave	26.7									at driveway
065	309 Grand Ave	Grand Ave	26.7									
065	402 Grand Ave	Grand Ave		24.0						<u> </u>	8	ramp
065	120 Highland Ave	Highland Ave	32.0							<u> </u>		
065	205 Highland Ave	Highland Ave	58.6							┣───		
065	205 Highland Ave	Highland Ave		42.0							8	ramp
065	210 Highland Ave	Highland Ave	26.7					·······		<u> </u>		
065	212 Highland Ave	Highland Ave	32.0					<u>.</u>				
065	301 Highland Ave 301 Highland Ave	Highland Ave Highland Ave	26.7 26.7									
065	2202 Kendall Ave	Kendall Ave	143.9							<u> </u>		
065	2202 Kendall Ave	Kendall Ave	40.0	<u></u>								replace piece at back of sidewalk?
065	2202 Kendall Ave	Kendall Ave	10.0	Acardonia in						<u>}</u>		piece at back of sidewalk
065	2206 Kendall Ave	Kendali Ave	58.6							<u> </u>		
065	2209 Kendall Ave	Kendall Ave	58.6		i							<u> </u>
065	2212 Kendall Ave	Kendall Ave	26.7		1			- Address				
065	2214 Kendall Ave	Kendall Ave	58.6		1					[
065	2217 Kendalí Ave	Kendall Ave	26.7									at PL 2221, 1sq total
065	2218 Kendall Ave	Kendall Ave	58.6									
065	2221 Kendall Ave	Kendall Ave	5.3									at PL 2217, 1sq total
065	2225 Kendall Ave	Walnut St	26.7									
065	2226 Kendall Ave	Walnut St		30.0							8	2226/2228 frontage, ramp
065	2226 Kendall Ave	Walnut St	26.7							L		2226/2228 frontage
065	2313 Kendall Ave	Kendali Ave	26.7		<u> </u>	<u> </u>						at driveway
065	2313 Kendall Ave	Kendall Ave	26.7		ļ				<u> </u>			
065	2314 Kendall Ave	Kendall Ave	53.3		ļ					<u> </u>		at driveway
065	2316 Kendall Ave	Kendall Ave	16.0			<u> </u>				┣───		at driveway, at PL 2320, 1sq total
065	2320 Kendall Ave	Kendall Ave	16.0		L	L	I		L	L	L	at driveway, at PL 2316, 1sq total

							5 Sidewalk ontract #863					
Ward	Address	Frontage	Remove & Replace 5" Sidewalk (SF)	Remove & Replace 7" Sidewalk (SF)	5" New Sidewalk (SF)	7" New Sidewalk (SF)	Remove Concrete SW & Drive (SF)	Bus Pads (SF)	Remove & Replace C&G (LF)	Adj. MH (EA)	Detectable Warning Field (SF)	Comments
065	2325 Kendall Ave	Kendall Ave	26.7	an a real a subserve server a		and a the ride of and rade		and the second second second second second second second second second second second second second second second	an il sur da sur data data data data data data data dat	299 <u>8</u> 1.2249		
065	2401 Kendall Ave	Chestnut St	26.7	[1	[
065	2402 Kendall Ave	Chestnut St	32.0									
065	2402 Kendall Ave	Kendall Ave	26.7									
065	2405 Kendall Ave	Kendall Ave	26.7			<u> </u>		<u> </u>				at PL 2409, 1sq total
065	2409 Kendall Ave	Kendall Ave	10.7						[······			at PL 2405, 1sq total
065	2417 Kendall Ave	Kendall Ave	26.7	l			1					
065	2418 Kendall Ave	Kendall Ave	58.6									2418/2420 frontage
065	2425 Kendall Ave	Highland Ave	26.7									2410/2420 Holitage
065	2425 Kendall Ave	Highland Ave	20.7	30.0				<u> </u>			8	rom n
								<u> </u>				ramp
065	2426 Kendall Ave	Highland Ave Kendall Ave	13.3	52.0							8	ramp
065	2503 Kendall Ave											pl@2507, 1 stone total
065	2507 Kendall Ave	Kendall Ave	13.3							<u> </u>		pl@2503, 1 stone total
065	2520 Kendall Ave	Kendall Ave	26.7			<u> </u>		<u> </u>	<u> </u>			
065	2521 Kendall Ave	Kendall Ave	26.7	<u> </u>	21.5	<u> </u>		<u> </u>			h	
065	2547 Kendall Ave 2547 Kendall Ave	Kendall Ave Kendall Ave	32.0		31.5	<u> </u>		<u> </u>	<u> </u>			waterway
065		A CONTRACTOR OF A CONT					 					······
065	2554 Kendall Ave	Kendall Ave	53.3				<u> </u>					
065	2560 Kendall Ave	Grand Ave	26.7	20.0								
065	2560 Kendall Ave 2560 Kendall Ave	Grand Ave Kendall Ave	26.7	30.0		<u> </u>		<u> </u>		<u> </u>		top of ramp
065	2615 Kendall Ave	Kendall Ave	26.7			I						
065	2633 Kendall Ave	Kendali Ave	32.0	l		<u> </u>						
065	2638 Kendall Ave	Kendall Ave	32.0					<u> </u>				at PL 2642, 2sq total
065	2642 Kendall Ave	Kendall Ave	32.0									at PL 2638, 2sq total
065	2650 Kendall Ave	Farley Ave	85.3									
065	2650 Kendall Ave	Farley Ave		40.0				<u> </u>			8	ramp
065	2650 Kendall Ave	Kendall Ave		30.0							8	ramp
065	2650 Kendall Ave	Farley Ave	28.2									keystone to adjust ramps
065	2701 Kendall Ave	Farley Ave	53.3	<u> </u>	1		1	<u>} </u>				
065	2701 Kendall Ave	Farley Ave	26.7					<u> </u>		<u> </u>		
065	2702 Kendall Ave	Farley Ave	26.7				1	<u> </u>				
065	2703 Kendall Ave	Kendall Ave	170.6		1		1	1				
065	2703 Kendall Ave	Kendali Ave	26.7			<u> </u>		<u> </u>				
065	2714 Kendall Ave	Kendall Ave	26.7									
065	2717 Kendall Ave	Kendall Ave	26.7	1	İ			1				
065	2717 Kendall Ave	Kendall Ave	26.7		İ				İ			
065	2730 Kendall Ave	Kendall Ave	26.7		1	-						
065	2733 Kendall Ave	Kendall Ave	26.7									
065	2737 Kendall Ave	Kendall Ave	26.7									at driveway
065	2749 Kendall Ave	Kendall Ave	21.3					[at PL 2753, 1sq total
065	2750 Kendall Ave	Kendall Ave	8.0									at PL 401 N Franklin, 1sq total
065	2753 Kendall Ave	Kendall Ave	32.0									
065	2753 Kendall Ave	Kendall Ave	5.3									at driveway, at PL 2749, 1sq total
065	2755 Kendall Ave	N Franklin Ave	26.7									
065	2722 Lynn Ter	Lynn Ter	58.6									
065	2722 Lynn Ter	Lynn Ter		60.0							8	ramp
065	2722 Lynn Ter	Lynn Ter	117.3									
065	2726 Lynn Ter	Lynn Ter	58.6	<u> </u>		L	<u> </u>	<u> </u>	I			L

							5 Sidewalk	•				
		the second strand state of the second state of the second state of the second state of the second state of the	N 13	and the state of the State of State	an an transmitte and Room	Ç	ontract #863	32	ALLOWS AND AN U		the second states with some	
			Remove &	Remove &	5" New	7" New	Remove	Bus	Remove &	Adj.	Detectable	
Ward	Address	Frontage	Replace 5"	Replace 7"	Sidewalk	Sidewalk	Concrete	Pads	Replace	мн	Warning	Comments
			Sidewalk (SF)	State of the second second second	(SF)	(SF)	SW &	(SF)	C&G (LF)	(EA)	Field (SF)	
A. C. C. C. C. C. C. C. C. C. C. C. C. C.			a finan a finan a finan a finan a finan a finan a finan a finan a finan a finan a finan a finan a finan a finan				Drive (SF)			in de alta Si		
	2730 Lynn Ter	Lynn Ter	117.3									
065	2738 Lynn Ter	Lynn Ter	58.6									2734 frontage
065	2613 Mason St	Mason St	26.7		<u> </u>							
065	2626 Mason St	Mason St	26.7									at driveway
065	2629 Mason St	Mason St	26.7									
065	2632 Mason St	Mason St	32.0						ĺ			
065	2650 Mason St	Farley Ave	58.6									
065	2650 Mason St	Farley Ave		26.7							L	part of ramp
065	2702 Mason St	Mason St	26.7									
065	2702 Mason St	Farley Ave		60.0					20		8	ramp and curb
065	2702 Mason St	Farley Ave	28.2									keystone
065	2702 Mason St	Mason St	53.3									
065	2703 Mason St	Farley Ave		56.0					20		8	ramp and curb, make 2 separate ramps?
065	2703 Mason St	Mason St	85.3									
065	2703 Mason St	Farley Ave	80.0									sidewalk to lower ramps for ADA
065	2707 Mason St	Mason St	26.7									
065	2710 Mason St	Mason St	26.7									
065	2711 Mason St	Mason St	37.3									at driveway
065	2712 Mason St	Mason St	26.7									
065	2722 Mason St	Mason St	26.7				-					
065	2729 Mason St	Mason St	26.7									at driveway
065	2730 Mason St	Mason St	10.7									at PL 2742, 2sq total
065	2741 Mason St	Mason St	85.3				L					
065	2741 Mason St	Mason St	26.7	 						L	ļ	
065	2741 Mason St	N Franklin Ave							10		<u> </u>	curb thru ramp
	2742 Mason St	N Franklin Ave		64.0						L	8	ramp across N Franklin
065	2742 Mason St	N Franklin Ave	80.0						ļ		<u> </u>	sidewalk to lower ramps for ADA
065	2742 Mason St	Mason St	53.3				ļ	<u> </u>	ļ		<u> </u>	at PL 2730, 2sq total
065	2742 Mason St	Mason St	53.3									
	2742 Mason St	Mason St	26.7	<u> </u>					 	ļ		
065	2742 Mason St	Mason St	32.0	64.0	<u> </u>						8	ramp across Mason
065	2616 Park Pl	Park Pl	32.0		30.0						<u> </u>	waterway
065	2616 Park Pl 2622 Park Pl	Park Pl Park Pl	26.7		30.0	<u> </u>					ł	
065	2622 Park Pl 2626 Park Pl	Park Pl	26.7	· · · · · ·							ł	· · · · · · · · · · · · · · · · · · ·
	2630 Park Pl	Park Pl	53.3								t	NA still under warranty from 2017?
065	2208 Regent St	Regent St		32.0	<u> </u>							7" at commercial driveway
065	2208 Regent St 2224 Regent St	Ash St	80.0	32.0							<u>+</u>	
065	2436 Regent St	Highland Ave	25.0			<u>+</u>						and a second definition and a second definition and a second definition of the second definition
065	2436 Regent St 2436 Regent St	Highland Ave	25.0	· · · · · · · · · · · · · · · · · · ·					<u> </u>	<u> </u>		
- 005	2430 Negent St		20.7						<u> </u>			
065	2436 Regent St	Highland Ave						80.0				(05-15) E side of Highland Ave, N of Regent St. Bus pad only (approx. 8'x10'). Possibly install with Madison West HS building addition project.
065	2708 Regent St	Regent St	26.7									
065	2718 Regent St	Regent St	26.7									at driveway
065	2728 Regent St	Regent St	26.7									at driveway
065	2732 Regent St	Regent St	26.7								L	at driveway
065	2736 Regent St	Regent St	53.3							L		
065	2 Speedway Rd	Speedway Rd	26.7						<u> </u>	<u> </u>	L	Resurrection Cemetary, next to ramp by Regent St

							5 Sidewalk ontract #863	•				
Ward	Address	Frontage	Remove & Replace 5" Sidewalk (SF)	Remove & Replace 7" Sidewalk (SF)	5" New Sidewalk (SF)	7" New Sidewalk (SF)	Remove Concrete SW & Drive (SF)	Bus Pads (SF)	Remove & Replace C&G (LF)	Adj. MH (EA)	Detectable Warning Field (SF)	Comments
065	2 Speedway Rd	Speedway Rd	29.3									Resurrection Cemetary
065	2 Speedway Rd	Speedway Rd	26.7									Resurrection Cemetary
065	2 Speedway Rd	Speedway Rd	26.7									Resurrection Cemetary
065	2 Speedway Rd	Speedway Rd		42.6							8	ramp, Resurrection Cemetary, by Regent St
065	2 Speedway Rd	Speedway Rd	26.7									Resurrection Cemetary
065	2 Speedway Rd	Speedway Rd	53.3								í	Resurrection Cemetary
065	2 Speedway Rd	Speedway Rd	26.7									Resurrection Cemetary
065	2 Speedway Rd	Speedway Rd	239.9									Resurrection Cemetary
065	2 Speedway Rd	Speedway Rd	26.7							<u> </u>		Resurrection Cemetary
	2 Speedway Rd	Speedway Rd	26.7						 			Resurrection Cemetary
065	2 Speedway Rd	Speedway Rd	29.3									Resurrection Cemetary
065	2 Speedway Rd	Speedway Rd	26.7									Resurrection Cemetary
065	2 Speedway Rd	Speedway Rd	213.2							<u> </u>		Resurrection Cemetary
065	2 Speedway Rd	Speedway Rd		<u> </u>				30.0				(05-16) N side of Speedway Rd, E of Hillcrest Dr. Bus pad only (approx. 10'x3'). Resurrection Cemetary.
065	3610 Speedway Rd	Hillcrest Dr	111.9							<u> </u>		Cress Funeral
065	3610 Speedway Rd	Hillcrest Dr	111.9							<u> </u>		Cress Funeral
	3610 Speedway Rd	Hillcrest Dr	197.2			·····				┣───		Cress Funeral, TCI manhole in section
	3610 Speedway Rd	Speedway Rd	26.7									Cress Funeral
065	3610 Speedway Rd	Hillcrest Dr	26.7							┣──		Cress Funeral
065	3610 Speedway Rd	Hillcrest Dr	165.2			<u> </u>						Cress Funeral
065	3610 Speedway Rd	Hillcrest Dr	138.6									Cress Funeral
	3610 Speedway Rd	Hillcrest Dr			24.0					<u> </u>		waterway, Cress Funeral
065	3620 Speedway Rd	Speedway Rd	111.9							<u> </u>		
065	3624 Speedway Rd	Speedway Rd	90.6						1	<u> </u>		at PL 237 S Franklin, 5sg total
065	2602 Stevens St	Stevens St	26.7						h	<u> </u>		
065	2613 Stevens St	Stevens St	26.7							<u> </u>		
065	2617 Stevens St	Stevens St	26.7							<u> </u>		
065	2619 Stevens St	Stevens St	32.0							1		
065	2627 Stevens St	Stevens St	26.7									
065	2628 Stevens St	Stevens St	42.6									at PL 2632, 2sq total
065	2632 Stevens St	Stevens St	10.7									at PL 2628, 2sq total
065	2640 Stevens St	Farley Ave		24.0							8	ramp across Farley
065	2705 Stevens St	Stevens St	10.7									at driveway, at PL 418 Farley, 1sq total
065	2709 Stevens St	Stevens St	32.0									
065	2710 Stevens St	Stevens St	53.3									Stevens Street Playground Park
065	2713 Stevens St	Stevens St	26.7									
065	2717 Stevens St	Stevens St	53.3									at driveway
065	2721 Stevens St	Stevens St	26.7									at driveway
065	2721 Stevens St	Stevens St	26.7							L		
065	2733 Stevens St	Stevens St	26.7									
065	2737 Stevens St	Stevens St	26.7									
	2747 Stevens St	Stevens St	85.3		L	ļ			L	L		
065	2223 University Ave	University Ave	26.7						ļ	<u> </u>		
065	2223 University Ave	University Ave	26.7									utility manhole in section
065	2302 University Ave	Walnut St	223.9							ļ		2300/2302 building frontage
065	2302 University Ave	University Ave		56.0					20	<u> </u>	8	install type "X" curb as needed for ramp
065	2302 University Ave	University Ave		64.0					ļ		8	ramp
065	2355 University Ave	Chestnut St		26.7			L		I		1	7" at commercial driveway, 2383 frontage

影

							t 5 Sidewalk Contract #863	-				
Ward	Address	Frontage	Remove & Replace 5" Sidewalk (SF)	Remove & Replace 7" Sidewalk (SF)	5" New Sidewalk (SF)	7" New Sidewalk (SF)	Remove Concrete SW & Drive (SF)	Bus Pads (SF)	Remove & Replace C&G (LF)	Adj. MH (EA)	Detectable Warning Field (SF)	Comments
065	2401 University Ave	Chestnut St	26.7									
065	2401 University Ave	Chestnut St	26.7									
065	2401 University Ave	Chestnut St	26.7		1							at driveway
065	2417 University Ave	University Ave	117.3					<u> </u>				
065	2424 University Ave	University Ave	192.0					<u> </u>				Best Western hotel
065	2424 University Ave	University Ave		102.0			1	<u> </u>		<u> </u>	16	ramps
065	2424 University Ave	University Ave		36.0			†				8	Best Western hotel, ramp
065	2424 University Ave	University Ave	77.0									Best Western hotel
065	2424 University Ave	University Ave	77.0				-	<u> </u>		1		Best Western hotel
065	2433 University Ave	University Ave	53.3									2421 frontage, utility vault in section
065	2433 University Ave	University Ave		26.7				<u> </u>	f			2421 frontage, 7" at commercial driveway
065	2500 University Ave	Highland Ave		29.3							<u> </u>	7"@dw
065	2500 University Ave	University Ave	26.7	23.3		-						Lombardinos
065	2550 University Ave	University Ave	30.0						<u> </u>	-		by 2540
065	2550 University Ave	University Ave	66.0				+	┝──	}			by 2560
065	2550 University Ave	University Ave	61.3									across from 2585 University, open lot
065	2553 University Ave	University Ave	01.5	26.7				<u> </u>				asphalt @dw
065	2601 University Ave	University Ave	80.0				<u> </u>	<u> </u>	<u> </u>			
065	2611 University Ave	University Ave	60.0				<u> </u>	<u> </u>				2609/2611 frontage, terrace sections
065	2613 University Ave	University Ave	26.7			1	h	[f		[
065	2625 University Ave	University Ave	69.3					<u> </u>	<u> </u>			at PL 2631, 3sq total, MG&E manhole in section
065	2631 University Ave	University Ave	16.0						<u> </u>			at PL 2625, 3sq total, MG&E manhole in section
065	2639 University Ave	Farley Ave	26.7				h		<u> </u>			
065	2639 University Ave	University Ave	26.7			1	1	<u> </u>				
065	2701 University Ave	Farley Ave	37.3				T					MG&E vault next to sidewalk, replace stone or have MG&E fix border?
065	2701 University Ave	Farley Ave	26.7				1	1		1		
065	2701 University Ave	Farley Ave	37.3									MG&E vault next to sidewalk, replace stone or have MG&E fix border?
065	2701 University Ave	Farley Ave		32.0								7" at commercial driveway, asphalt drive
065	2701 University Ave	Farley Ave		32.0						T		7" at commercial driveway, asphalt drive
065	2757 University Ave	N Franklin Ave	26.7									Water Utility Well
065	2757 University Ave	N Franklin Ave		32.0								7" at commercial driveway, Water Utility Well
065	2201 Van Hise Ave	N Allen St	26.7									
065	2201 Van Hise Ave	Van Hise Ave	117.3									
065	2201 Van Hise Ave	Van Hise Ave		56.0			ļ	L	L		8	ramp
065	2201 Van Hise Ave	Van Hise Ave							8			curb section
065	2202 Van Hise Ave	N Allen St	117.3		<u> </u>		<u> </u>			L		
065	2202 Van Hise Ave	N Allen St	53.3				I	<u> </u>			L	utility manhole in section
065	2213 Van Hise Ave	Van Hise Ave	32.0		ļ	L	<u> </u>	<u> </u>				
065	2215 Van Hise Ave	Van Hise Ave	26.7		ļ			<u> </u>		 		
065	2215 Van Hise Ave	Van Hise Ave	26.7				ļ	<u> </u>	<u> </u>	ļ		
065	2215 Van Hise Ave	Van Hise Ave	26.7		ļ	ļ	<u> </u>		<u> </u>			at driveway
065	2215 Van Hise Ave	Van Hise Ave	80.0	·····	<u> </u>	ļ		<u> </u>		ļ		
065	2220 Van Hise Ave	Elm St	26.7		l	<u> </u>	l	┣		<u> </u>		
065	2227 Van Hise Ave	Ash St	26.7			<u> </u>			<u> </u>		l	
065	2230 Van Hise Ave	Van Hise Ave	26.7		 	 	<u> </u>			[<u></u>
065	2230 Van Hise Ave	Van Hise Ave	26.7			ļ		┣───	<u> </u>			
065	2230 Van Hise Ave	Ash St	26.7		<u> </u>	1	L	L	L	L	l	

			····				5 Sidewalk	-			-	
Address Tax	e e e transferencia e a transferencia e a transferencia e a transferencia e a transferencia e a transferencia e	ann an dùtha an ann an Airteach an Airteach	en en statistiken er en statistiken besteller de statistiken besteller de statistiken besteller de statistiken Besteller	n in service and the	Stimetrate All State	Li NSR (Propulsion Colored	ontract #863	12 damas norma silvit	an Marada Wanana Taka	e naikanan si	Account was the course	Stand of Assard The second second second second second second second second second second second second second
			Remove &	Remove &	5" New	7" New	Remove	Bus	Remove &	Adi.	Detectable	
Ward	Address	Frontage	Replace 5"	Replace 7"	Sidewalk	Sidewalk	Concrete	Pads	Replace	мн	Warning	Comments
			Sidewalk (SF)	1991) - Bres - Alleriger		(SF)	SW & Drive (SF)	(SF)	C&G (LF)	(EA)	Field (SF)	
065	2230 Van Hise Ave	Ash St	26.7	an an 1990 an 1997 an 1997 an								
065	2306 Van Hise Ave	Van Hise Ave	26.7									
065	2310 Van Hise Ave	Van Hise Ave	26.7								1	
065	2314 Van Hise Ave	Chestnut St	26.7									
	2402 Van Hise Ave	Chestnut St	32.0									
065	2402 Van Hise Ave	Chestnut St	111.9									
	2410 Van Hise Ave	Van Hise Ave	58.6									
065	2424 Van Hise Ave	Van Hise Ave	32.0									
065	2533 Van Hise Ave	Van Hise Ave	26.7									
	2539 Van Hise Ave	Van Hise Ave	26.7									at PL 2545, 1sq total
	2540 Van Hise Ave	Van Hise Ave	26.7								+	
065	2545 Van Hise Ave	Van Hise Ave	26.7									
065	2545 Van Hise Ave	Van Hise Ave	26.7									at PL 2539, 1sq total
065	2548 Van Hise Ave	Van Hise Ave	143.9									
065	2550 Van Hise Ave	Grand Ave	26.7									
065	2550 Van Hise Ave	Grand Ave	26.7									
065	2551 Van Hise Ave	Grand Ave	26.7									
065	2648 Van Hise Ave	Farley Ave	32.0								1	
065	2649 Van Hise Ave	Farley Ave	52.0	56.0							8	
065	2649 Van Hise Ave	Farley Ave	-	30.0							, ů	part of ramp
065	2701 Van Hise Ave	Farley Ave	53.3									partonionip
065	2701 Van Hise Ave	Van Hise Ave	53.3									
065	2707 Van Hise Ave	Van Hise Ave	26.7									
065	2707 Van Hise Ave	Van Hise Ave	26.7									
065	212 Walnut St	Walnut St	26.7									
065	212 Walnut St	Walnut St	26.7									
065	302 Walnut St	Walnut St	26.7									
065	321 Walnut St	Walnut St		30.0							8	ramp across Walnut
065	321 Walnut St	University Ave		42.0							8	ramp across University
065	321 Walnut St	Walnut St	32.0									
065	321 Walnut St	Walnut St	26.7									next to ramps
065	321 Walnut St	University Ave	26.7									
066	225 N Blackhawk Ave	Bluff St				35.0		350.0	15		8	(05-08) S side of Bluff St, E of N Blackhawk Ave. Bus pad (approx. 10'x10'), walkway (approx. 50'x5'), ramp.
066	2926 Bluff St	Bluff St	26.7									
066	2934 Bluff St	Bluff St	5.3									at PL 2938, 1sq total
066	2938 Bluff St	Bluff St	26.7									at driveway, at PL 2934, 1sq total
066	2942 Bluff St	Bluff St	32.0									
066	3006 Bluff St	Bluff St	53.3								.	at driveway
066	3303 Bluff St	Du Rose Ter	32.0								ļ	
066	219 Du Rose Ter	Du Rose Ter	42.6									at PL 223, 2sq total
066	223 Du Rose Ter	Du Rose Ter	16.0								 	at PL 219, 2sq total
066	227 Du Rose Ter	Du Rose Ter	85.3									
066	231 Du Rose Ter	Du Rose Ter	117.3									
066	301 Eugenia Ave	Bluff St	26.7									
066	301 Eugenia Ave	Bluff St	26.7							ļ		
066	301 Eugenia Ave	Eugenia Ave	30.0									replace existing terrace walk/waterway
066	301 Eugenia Ave	Eugenia Ave	143.9									
066	305 Eugenia Ave	Eugenia Ave	53.3		I	L	L		l	L	J	at driveway

[: 5 Sidewalk ontract #863	-				
24.54			Constitution and	len de l'An XV (94			Remove	ni (kate			ante starre	
		man and a state of the	Remove &	Remove &	5" New	7" New	Concrete	Bus	Remove &	Adj.	Detectable	
Ward	Address	Frontage	Replace 5"	Replace 7"	Sidewalk	Sidewalk	SW &	Pads	Replace	MH	Warning	Comments
			Sidewalk (SF)	Sidewalk (SF)	(SF)	(SF)	Drive (SF)	(SF)	C&G (LF)	(EA)	Field (SF)	
066	305 Eugenia Ave	Eugenia Ave	85.3	in the second second second second second second second second second second second second second second second	All of the South of All and a second			ini ni ilinan		and a first of	an an an an an an an an an an an an an a	an an an an an an an an an an an an an a
066	305 Eugenia Ave	Eugenia Ave			30.0							waterway
066	309 Eugenia Ave	Eugenia Ave	64.0							<u> </u>		309/311 frontage, at driveway, asphalt drive
066	405 Eugenia Ave	Palomino Ln	32.0							<u> </u>		406 Palomino Ln frontage
066	405 Eugenia Ave	Palomino Ln	58.6									406 Palomino Ln frontage
066	603 Eugenia Ave	Eugenia Ave	26.7							<u> </u>		at PL 607, 1sq total
066	607 Eugenia Ave	Eugenia Ave	5.3									at PL 603, 1sq total
066	619 Eugenia Ave	Eugenia Ave	80.0						<u> </u>	<u> </u>		at driveway
066	126 N Franklin Ave	N Franklin Ave	53.3							┝───		
066	206 N Franklin Ave	N Franklin Ave	26.7									at driveway
066	206 N Franklin Ave	N Franklin Ave	111.9	· · · · ·	<u> </u>					<u> </u>		
066	210 N Franklin Ave	N Franklin Ave	26.7							<u> </u>		NA since damage from tree removal by city
066	214 N Franklin Ave	N Franklin Ave	20.7	48.0						<u> </u>	8	
066	214 N Franklin Ave	N Franklin Ave		64.0					6	<u> </u>	8	ramp curb and ramp
066	302 N Franklin Ave	N Franklin Ave	32.0	04.0	<u> </u>					<u> </u>		
066	302 N Franklin Ave	N Franklin Ave	32.0	30.0						<u> </u>		top of ramp
066	318 N Franklin Ave	Kendall Ave	117.3	50.0						<u> </u>	<u> </u>	
066	318 N Franklin Ave	N Franklin Ave	26.7	· ···								
066	4 N Franklin Ave	N Franklin Ave	26.7					_				
066	502 N Franklin Ave	N Franklin Ave	26.7									
066	518 N Franklin Ave	N Franklin Ave	26.7							<u> </u>		
066	518 N Franklin Ave	N Franklin Ave	53.3							 		
066	602 N Franklin Ave	N Franklin Ave							15	<u> </u>		curb section at ramp, may need asphalt repair
066	602 N Franklin Ave	N Franklin Ave	26.7							<u> </u>		
066	602 N Franklin Ave	Shepard Ter	58.6						-			522 Shepard Ter frontage
066	602 N Franklin Ave	Shepard Ter	58.6							<u> </u>		522 Shepard Ter frontage
066	11 Glenway St	Glenway St	26.7				1			 		at driveway
066	126 Glenway St	Larkin St	26.7							<u> </u>		Reservoir Park
066	143 Glenway St	Glenway St		80.0						<u> </u>	8	bottom of ramp
066	201 Glenway St	Glenway St	26.7									at driveway
066	201 Glenway St	Glenway St	32.0									keystone
066	21 Glenway St	Glenway St	53.3									at PL 25, 2sq total
066	21 Glenway St	Glenway St	26.7									at driveway
066	25 Glenway St	Glenway St	26.7									
066	25 Glenway St	Glenway St	10.7									at PL 21, 2sq total
066	25 Glenway St	Glenway St	26.7									
066	25 Glenway St	Glenway St	53.3									
066	301 Glenway St	Hammersley Ave	95.9							L		at driveway, at PL 302 Waverly Pl on Hammersley
066	321 Glenway St	Glenway St	26.7							L	<u> </u>	
066	3118 Harvey St	Harvey St	106.6					<u> </u>		<u> </u>		
066	3118 Harvey St	Harvey St	26.7							L		at PL 3124, 1sq total
066	3124 Harvey St	Harvey St	90.6							ļ	ļ	
	3124 Harvey St	Harvey St	16.0							L		at PL 3118, 1sq total
066	3301 Harvey St	Harvey St	26.7									
066	3311 Harvey St	Harvey St		32.0						L		7" at commercial driveway
066	3311 Harvey St	Harvey St	53.3					<u> </u>				
066	3311 Harvey St	Harvey St	26.7							L		
066	3319 Harvey St	Harvey St	<u> </u>	32.0								7" at commercial driveway
066	3325 Harvey St	Harvey St	85.3		l					L	I	at driveway

			,			District	5 Sidewalk	Repairs				
							ontract #863	-				
dis 1920.	C. C. C. C. Carrow, Part Son Market		nete d'arreit de l	l soste antes	ware ware and the	eftere instand	Remove	- Deterativ		a ha a sha sha sh	verse and the second	a de la calendaria de la contra de la contra de la contra de la contra de la contra de la contra de la contra d
			Remove &	Remove &	5" New	7" New	Concrete	Bus	Remove &	Adj.	Detectable	
Ward	Address	Frontage	Replace 5"	Replace 7"	Sidewalk	Sidewalk	SW &	Pads	Replace	МН	Warning	Comments
		والمحاجب المحاجب	Sidewalk (SF)	Sidewalk (SF)	(SF)	(SF)	Drive (SF)	(SF)	C&G (LF)	(EA)	Field (SF)	
066	715 Hill St	Hill St	36.0			an an an an an an an an an an an an an a					ine fan Seaf Staff fan	terrace section, parking sign in section
066	715 Hill St	Hill St	75.0]					terrace sections, sign in section
066	715 Hill St	Hill St	53.3									
	715 Hill St	Hill St	26.7	· · · · · · · · · · · · · · · · · · ·								
066	715 Hill St	Hill St	75.0									terrace sections, sign in section
066	715 Hill St	Hill St	117.3			<u> </u>						
066	715 Hill St	Hill St	117.3									
		Hill St										terrace section
066	725 Hill St		26.7						l			
066	725 Hill St	Hill St		32.0	ļ							7" at commercial driveway, asphalt drive
066	725 Hill St	Hill St	32.0		ļ							asphalt at back of sidewalk
066	725 Hill St	Hill St		26.7				······				7" at commercial driveway
066	725 Hill St	Hill St		32.0				<u> </u>				7" at commercial driveway, asphalt drive
066	3701 Hillcrest Dr	Hillcrest Dr		25.0								top of ramp
066	3702 Hillcrest Dr	Hillcrest Dr		30.0								top of ramp
066	3702 Hillcrest Dr	Hillcrest Dr	26.7									
	3702 Hillcrest Dr	Hillcrest Dr	53.3			<u> </u>			_			
066	3717 Hillcrest Dr	Hillcrest Dr	26.7			<u> </u>						
066	3725 Hillcrest Dr	Hillcrest Dr	53.3			<u> </u>			 			at driveway
066	3737 Hillcrest Dr	Hillcrest Dr	26.7			ļ						at driveway
066	3737 Hillcrest Dr	Hillcrest Dr	8.0			<u> </u>			 			at PL 3741, 1sq total
066	3741 Hillcrest Dr	Hillcrest Dr	21.3									at PL 3737, 1sq total
066	3814 Hillcrest Dr	Larkin St	26.7			<u> </u>						possible utility work at site?
066	2811 Kendall Ave 2813 Kendall Ave	Kendall Ave Kendall Ave	32.0 58.6									at driveway, at PL 2813, 3sq total
066	2813 Kendall Ave	Kendall Ave	26.7	· · · · · · · · · · · · · · · · · · ·								at PL 2811, 3sq total
066	2817 Kendall Ave	Kendall Ave	80.0									
066	2821 Kendall Ave	Kendall Ave	26.7		+							
066	133 Larkin St	Larkin St	26.7									stone blocks at back of sidewalk
066	141 Larkin St	Larkin St	26.7									
	25 Larkin St	Larkin St	26.7		1							
066	2801 Mason St	N Franklin Ave	26.7									
066	2805 Mason St	Mason St	32.0			· · · · · · · · · · · · · · · · · · ·		<u> </u>				at driveway
066	2817 Mason St	Mason St	26.7									
066	301 Palomino Ln	Palomino Ln		4.0	· · · ·							corner of ramp
066	301 Palomino Ln	Bluff St	32.0									
066	302 Palomino Ln	Bluff St	26.7									
066	306 Palomino Ln	Palomino Ln	26.7		1							at driveway
066	315 Palomino Ln	Palomino Ln	80.0		1				1			
066	409 Palomino Ln	Palomino Ln	26.7			1						409 frontage
066	409 Palomino Ln	Palomino Ln	26.7		[401 frontage
066	2802 Regent St	N Franklin Ave	32.0			1						
066	2802 Regent St	N Franklin Ave	32.0									at driveway
066	2802 Regent St	N Franklin Ave	26.7									
066	2802 Regent St	N Franklin Ave		64.0							8	ramp
066	2814 Regent St	Regent St		52.0								replace apron at 100% assess
066	2828 Regent St	Regent St	26.7									
066	2842 Regent St	Regent St		36.0					15		8	curb and ramp
066	2875 Regent St	Glenway St		42.0							8	ramp
066	2875 Regent St	Glenway St	58.6									

Ð

							t 5 Sidewalk Contract #863					
Ward	Address	Frontage	Remove & Replace 5" Sidewalk (SF)	방법을 다 올랐다는 전망 관광장	Sidewalk	7" New Sidewalk (SF)	Remove Concrete SW & Drive (SF)	Bus Pads (SF)	Remove & Replace C&G (LF)	Adj. MH (EA)	Detectable Warning Field (SF)	Comments
066	3801 Regent St	Larkin St		32.0								7" at commercial driveway
066	3801 Regent St	Larkin St	26.7									
066	3802 Regent St	Regent St	58.6		1							Hoyt School
066	3802 Regent St	Regent St	42.6									Hoyt School, at PL Hoyt Park, 2sq total
066	3802 Regent St	Regent St	26.7		1							Hoyt School
066	3802 Regent St	Regent St	32.0				1					Hoyt School
066	3802 Regent St	Regent St		26.7			1					Hoyt School, 7" at asphalt path
066	3802 Regent St	Regent St	58.6				1	<u> </u>		 		Hoyt School
066	3902 Regent St	Regent St	16.0					<u> </u>		<u> </u>		Hoyt Park, at PL Hoyt School, 2sq total
066	3902 Regent St	Regent St	26.7								1	Hoyt Park
066	3902 Regent St	Regent St	26.7		1						1	Hoyt Park
066	3902 Regent St	Regent St	53.3					<u> </u>		1		Hoyt Park
066	3902 Regent St	Regent St	106.6				1					Hoyt Park
066	2821 Ridge Rd	Ridge Rd	32.0									
066	2821 Ridge Rd	Glenway St	26.7						1		1	
066	401 Ridge St	Kendall Ave	32.0						1			с. аныналардын айлалардын айлай айлай айлай айлай айлай айлай айлай айлай айлай айлай айлай айлай айлай айлай а
066	401 Ridge St	Kendall Ave	26.7						l			
066	401 Ridge St	Ridge St						120.0				(05-09) E side of Ridge St, N of Kendall Ave. Bus pad only (approx. 12'x10').
066	402 Ridge St	Bluff St	53.3									
066	710 Ridge St	Ridge St						80.0				(05-10) W side of Ridge St, S of University Ave. Bus pad only (approx. 8'x10').
066	3705 Ross St	Ross St	53.3									at driveway
066	3705 Ross St	Ross St	26.7									
066	3714 Ross St	Ross St	26.7									
066	3718 Ross St	Ross St	26.7									
066	3722 Ross St	Ross St	26.7									at driveway
066	3725 Ross St	Ross St	26.7									
066	3730 Ross St	Ross St	32.0							í		
066	3733 Ross St	Ross St	58.6									
066	3733 Ross St	Ross St	26.7									at driveway
066	3737 Ross St	Ross St	32.0									
066	313 Shepard Ter	Kendall Ave	85.3									asphalt at back of sidewalk
066	314 Shepard Ter	Kendall Ave	186.6									Shepard Ter ROW extension onto Kendall Ave, behind ramp and extends into vehicle access road and driveway into property
066	314 Shepard Ter	Kendall Ave	53.3								1	
066	314 Shepard Ter	Kendall Ave	133.3			ļ	ļ				ļ	
066	314 Shepard Ter	Kendall Ave	26.7	······································			<u> </u>				ļ	
066	402 Shepard Ter	Kendall Ave	26.7		L	Ļ	ļ				<u> </u>	
066	510 Shepard Ter	Shepard Ter	26.7		ļ	 	<u> </u>	<u> </u>		 		
066	3734 Speedway Rd	Speedway Rd		170.6	L	ļ	ļ				ļ	7" at commercial driveway, gas station frontage
066	3734 Speedway Rd	Glenway St		111.9	ļ	<u> </u>	ļ	┝───	ļ	ļ	ļ	7" at commercial driveway
066	3738 Speedway Rd	Speedway Rd		85.3			l					7" at commercial driveway
066	3742 Speedway Rd	Speedway Rd	32.0		ļ	ļ	1	<u> </u>		ļ		AmeriTech manhole in section
066	3742 Speedway Rd	Speedway Rd	53.3			ļ		<u> </u>				*
066	3205 Stevens St	Bluff St	32.0								l	large apartment complex
066	3205 Stevens St	Bluff St		32.0								large apartment complex, 7" at commercial driveway, 4sq total section

							: 5 Sidewalk ontract #863					
Ward	Address	Frontage	Remove & Replace 5" Sidewalk (SF)		5" New Sidewalk (SF)	7" New Sidewalk (SF)	Remove Concrete SW & Drive (SF)	Bus Pads (SF)	Remove & Replace C&G (LF)	Adj. MH (EA)	Detectable Warning Field (SF)	Comments
066	3205 Stevens St	Bluff St		32.0								large apartment complex, 7" at commercial driveway, asphalt drive
066	3205 Stevens St	Bluff St	26.7									large apartment complex
066	3205 Stevens St	Bluff St	90.6								-	large apartment complex, next to driveway, 4sq total section
066	3205 Stevens St	Bluff St		85.3						1		large apartment complex, 7" at commercial driveway
066	3205 Stevens St	Stevens St	117.3									large apartment complex
066	3325 Stevens St	Palomino Ln	32.0									410 Palomino Ln frontage, at driveway
066	2801 University Ave	N Franklin Ave	80.0									Spirit gas station. Asphalt patch, no concrete sidewalk?
066	2801 University Ave	N Franklin Ave	80.0									currently has asphalt over
066	2875 University Ave	Ridge St	26.7									
066	2875 University Ave	Ridge St						80.0				(05-11) E side of Ridge St, S of University Ave. Bus pad only (approx. 8'x10').
066	302 Waverly Pl	Hammersley Ave	16.0									at PL 301 Glenway St on Hammersley, 4sg total
066	302 Waverly Pl	Hammersley Ave	26.7			1				<u> </u>		at driveway
066	313 Waverly Pl	Speedway Rd	30.0									
066	3713 Zwerg Dr	Zwerg Dr	26.7						·	<u> </u>		at driveway
066	3713 Zwerg Dr	Zwerg Dr	53.3									
066	3722 Zwerg Dr	Zwerg Dr	26.7									at driveway
068	4330 Bagley Pkwy	S Meadow Ln	20.7	32.0					15		8	+15' curb
067	4340 Bagley Pkwy	Bagley Pkwy	80.0	52.0					1.5			
067	4344 Bagley Pkwy	Bagley Pkwy	26.7			1						· · · · · · · · · · · · · · · · · · ·
067	4344 Bagley Pkwy	Bagley Pkwy	26.7			1			1			
067	4344 Bagley Pkwy	Bagley Pkwy	106.6		<u> </u>	1			1			
067	4348 Bagley Pkwy	S Midvale Blvd	26.7							<u> </u>		
067	4348 Bagley Pkwy	S Midvale Blvd	26.7									
067	4353 Bagley Pkwy	Bagley Pkwy	26.7									
067	4353 Bagley Pkwy	S Midvale Blvd						80.0				(05-03) E side of S Midvale Blvd, S of Bagley Pkwy. Bus pad only (approx. 8'x10').
067	202 N Blackhawk Ave	Regent St	26.7									
067	202 N Blackhawk Ave	Regent St	32.0									@dw
067	206 N Blackhawk Ave	N Blackhawk Ave	32.0									
067	210 N Blackhawk Ave	N Blackhawk Ave	64.0		1							
067	214 N Blackhawk Ave	N Blackhawk Ave	26.7		1	1			1			
067	218 N Blackhawk Ave	N Blackhawk Ave	26.7									
067	302 N Blackhawk Ave	N Blackhawk Ave	58.6									
067	314 N Blackhawk Ave	N Blackhawk Ave	58.6									
067	322 N Blackhawk Ave	N Hillside Ter	32.0									@dw
067	322 N Blackhawk Ave	N Hillside Ter	26.7									
067	432 N Blackhawk Ave	N Hillside Ter	26.7									@dw
067	436 N Blackhawk Ave	N Blackhawk Ave	32.0		L	<u> </u>						
067	440 N Blackhawk Ave	N Blackhawk Ave	58.6	ļ	ļ	<u> </u>						@dw
067	440 N Blackhawk Ave	N Blackhawk Ave	32.0								<u> </u>	@dw
067	514 N Blackhawk Ave	N Blackhawk Ave	58.6			<u> </u>	L					
067	522 N Blackhawk Ave	N Blackhawk Ave	26.7			<u> </u>						@dw
067	602 N Blackhawk Ave	N Owen Dr	26.7									
067	602 N Blackhawk Ave	N Blackhawk Ave	32.0			ļ						
067	702 Bruce Ct	Bruce Ct	26.7		ļ							@pl 3540 Lucia Crest, 2 stones total
067	706 Bruce Ct	Bruce Ct	32.0			ļ					<u> </u>	
067	713 Bruce Ct	Bruce Ct	26.7		L	1			1	L	1	@dw

.

							: 5 Sidewalk ontract #863		,			
Ward	Address	Frontage	Remove & Replace 5" Sidewalk (SF)	Remove & Replace 7" Sidewalk (SF)	5" New Sidewalk (SF)	7" New Sidewalk (SF)	Remove Concrete SW & Drive (SF)	Bus Pads (SF)	Remove & Replace C&G (LF)	Adj. MH (EA)	Detectable Warning Field (SF)	Comments
067	718 Bruce Ct	Bruce Ct	32.0					_				
067	722 Bruce Ct	Bruce Ct	26.7									
067	602 Eugenia Ave	N Owen Dr	26.7									
067	602 Eugenia Ave	Eugenia Ave	26.7							1		@pl 604, 1 stone total
067	604 Eugenia Ave	Eugenia Ave	10.7									@pl 602, 1 stone total
067	713 Eugenia Ave	Eugenia Ave	138.6									
067	714 Eugenia Ave	Eugenia Ave	58.6									
067	717 Eugenia Ave	Eugenia Ave	32.0									@dw
067	718 Eugenia Ave	Eugenia Ave	32.0									@dw
067	722 Eugenia Ave	Eugenia Ave	85.3									
067	725 Eugenia Ave	Eugenia Ave	26.7									
067	4351 Felton Pl	S Midvale Blvd						80.0				(05-01) E side of S Midvale Blvd, N of Mineral Point Rd. Bus pad only (approx. 8'x10').
067	206 Glenway St	Glenway St	26.7				L					
067	210 Glenway St	Glenway St	26.7								[
067	226 Glenway St	Glenway St	26.7									
067	3818 Hammersley Ave	Larkin St		30.0							8	bottom of ramp
067	3413 Harvey St	Eugenia Ave	133.3				ļ			<u> </u>		
067	3521 Heather Crest	N Owen Dr	32.0									@dw
067	3521 Heather Crest	Heather Crest	32.0				ļ					
067	3522 Heather Crest	N Owen Dr	32.0									
067	3525 Heather Crest	Heather Crest	26.7									@dw
067	3530 Heather Crest	Heather Crest	26.7									Damage from stump grubbing
067	3530 Heather Crest	Heather Crest	26.7		<u> </u>							
067	3538 Heather Crest 3545 Heather Crest	Heather Crest Heather Crest	26.7	<u> </u>								2 stones @dw
067	3550 Heather Crest	Heather Crest	18.7				<u> </u>					@pl 3554 1 stone total
067	3554 Heather Crest	N Meadow Ln	32.0	<u> </u>			<u> </u>					
	3554 Heather Crest	Heather Crest	13.3									@pl 3550 1 stone total
067	3554 Heather Crest	N Meadow Ln			24.0							waterway by inlet
067	714 Hill St	Hill St	32.0									Quarry Hill Building
067	3805 Hillcrest Dr	Hillcrest Dr	26.7									at driveway
	3805 Hillcrest Dr	Glenway St		120.0			1				8	ramp
067	3805 Hillcrest Dr	Glenway St	26.7						i	1	1	
067	3813 Hillcrest Dr	Hillcrest Dr	26.7		1							at driveway
067	4101 Hillcrest Dr	Westmorland Blvd	58.6									private tree
067	4125 Hillcrest Dr	Hillcrest Dr	26.7									
067	4129 Hillcrest Dr	Hillcrest Dr	26.7	-								
067	4129 Hillcrest Dr	Hillcrest Dr	26.7									
067	4133 Hillcrest Dr	Hillcrest Dr	26.7									at driveway
067	202 N Hillside Ter	Regent St	32.0									
067	205 N Hillside Ter	N Hillside Ter	26.7	ļ	ļ	ļ	ļ	ļ		ļ	ļ	
067	206 N Hillside Ter	N Hillside Ter	26.7		ļ			<u> </u>				
067	206 N Hillside Ter	N Hillside Ter	58.6				 					
067	209 N Hillside Ter	N Hillside Ter	32.0		ļ							@dw
067	209 N Hillside Ter	N Hillside Ter	21.3			<u> </u>						@pl 213, 1 stone total
067	213 N Hillside Ter	N Hillside Ter	16.0 32.0		<u> </u>							@pl 209, 1 stone total @dw
067	218 N Hillside Ter	N Hillside Ter N Hillside Ter	26.7							<u> </u>		
067	301 N Hillside Ter	IN HIISIGE LEF	26./	l		1	L	L	I	1	I	

							5 Sidewalk ontract #863	•				
Ward	Address	Frontage	Remove & Replace 5" Sidewalk (SF)	Remove & Replace 7" Sidewalk (SF)	5" New Sidewalk (SF)	7" New Sidewalk (SF)	Remove Concrete SW & Drive (SF)	Bus Pads (SF)	Remove & Replace C&G (LF)	Adj. MH (EA)	Detectable Warning Field (SF)	Comments
067	305 N Hillside Ter	N Hillside Ter	32.0	t territo for a service								
067	309 N Hillside Ter	N Hillside Ter	170.6	-								@dw
067	309 N Hillside Ter	N Hillside Ter	26.7									
067	310 N Hillside Ter	N Hillside Ter	21.3	·								@pl 314, 5 stones total
067	314 N Hillside Ter	N Hillside Ter	122.6									@pl 310, 5 stones total, @dw, sawcut at apron
067	317 N Hillside Ter	N Hillside Ter	26.7									@dw
067	318 N Hillside Ter	N Hillside Ter	32.0				<u> </u>					@dw
067	318 N Hillside Ter	N Hillside Ter	64.0									
067	322 N Hillside Ter	N Hillside Ter	32.0									@dw
067	326 N Hillside Ter	N Hillside Ter	175.9									@dw, private tree
067	330 N Hillside Ter	N Hillside Ter	53.3									@dw
067	338 N Hillside Ter	N Hillside Ter	16.0									@pl 342, 1 stone total
067	342 N Hillside Ter	N Hillside Ter	21.3			<u> </u>						@pl 338, 1 stone total
067	3510 N Hillside Ter	N Hillside Ter	32.0									
067	1 S Hillside Ter	Regent St	26.7								1	
067	10 S Hillside Ter	S Hillside Ter	26.7									@dw
067	13 S Hillside Ter	S Hillside Ter	106.6									
067	29 S Hillside Ter	S Hillside Ter	53.3									@dw
067	29 S Hillside Ter	S Hillside Ter	26.7									euw
067	30 S Hillside Ter	S Hillside Ter	26.7									@dw
067	34 S Hillside Ter	S Hillside Ter	26.7									pl@38, 6 stones total
067	37 S Hillside Ter	S Hillside Ter	26.7									
067	38 S Hillside Ter	S Hillside Ter	133.3									pl@34, 6 stones total
067	38 S Hillside Ter	S Hillside Ter	26.7									@dw
067	42 S Hillside Ter	S Hillside Ter	53.3									
067	46 S Hillside Ter	S Hillside Ter	26.7									@dw
067	46 S Hillside Ter	Bagley Pkwy	53.3									
067	5 S Hillside Ter	S Hillside Ter	80.0									
067	5 S Hillside Ter	S Hillside Ter	53.3									@dw
067	202 Larkin St	Larkin St	85.3									at driveway
067	208 Larkin St	Larkin St	80.0									NA replaced during most recent reconstruction
067	226 Larkin St	Larkin St	48.0									at driveway, at PL 232, 3sq total
067	232 Larkin St	Larkin St	42.6									at PL 226, 3sq total
067	306 Larkin St	Larkin St	85.3									at driveway
067	306 Larkin St	Larkin St			24.0							waterway
067	3501 Lucia Crest	N Blackhawk Ave	58.6									
067	3510 Lucia Crest	Lucia Crest	37.3									@pl 3514, 3 stones total
067	3510 Lucia Crest	Lucia Crest	117.3									
067	3514 Lucia Crest	Lucia Crest	53.3									@pl 3510, 3 stones total
067	3514 Lucia Crest	Lucia Crest	26.7									
067	3517 Lucia Crest	Lucia Crest	85.3									
067	3521 Lucia Crest	Lucia Crest	101.3								Į	
067	3522 Lucia Crest	Lucia Crest	58.6									
067	3529 Lucia Crest	Lucia Crest	58.6			ļ						
067	3533 Lucia Crest	Lucia Crest	58.6								ļ	@dw
067	3540 Lucia Crest	Lucia Crest	37.3								ļ	@pl 702 Bruce Ct, 2 stones total
067	3541 Lucia Crest	Lucia Crest	58.6									
067	3545 Lucia Crest	Lucia Crest	26.7				ļ					@dw
067	3545 Lucia Crest	Lucia Crest	85.3	L.,								1

환

							5 Sidewalk					
				A A A A A A A A A A A A A A A A A A A		C	ontract #863	2	12 Jan 20 Jun 1			
Ward	Address -	Frontage	Remove & Replace 5" Sidewalk (SF)	Remove & Replace 7" Sidewalk (SF)	5" New Sidewalk (SF)	7" New Sidewalk (SF)	Remove Concrete SW & Drive (SF)	Bus Pads (SF)	Remove & Replace C&G (LF)	Adj. MH (EA)	Detectable Warning Field (SF)	Comments
067	3548 Lucia Crest	N Meadow Ln	32.0									@dw
067	3549 Lucia Crest	Lucia Crest	138.6									private tree
067	3553 Lucia Crest	Lucia Crest	143.9									
067	3557 Lucia Crest	N Meadow Ln	64.0									
067	205 N Meadow Ln	N Meadow Ln	26.7									@dw
067	213 N Meadow Ln	N Meadow Ln	85.3									
067	213 N Meadow Ln	N Meadow Ln	26.7							[1	
067	217 N Meadow Ln	N Meadow Ln	58.6						1			
067	229 N Meadow Ln	N Meadow Ln	32.0			1						@dw
067	301 N Meadow Ln	N Meadow Ln	32.0									
067	301 N Meadow Ln	N Meadow Ln	26.7		1							@dw
067	313 N Meadow Ln	N Meadow Ln	175.9									@dw, @pl 317, 10 stones total, Need to sawcut at apron
067	317 N Meadow Ln	N Meadow Ln	95.9									@dw, @pl 313, 10 stones total
067	505 N Meadow Ln	N Meadow Ln	111.9									
067	614 N Meadow Ln	N Meadow Ln	168.0		1	1						public path to Midvale
067	614 N Meadow Ln	N Meadow Ln		36.0							8	ramp
067	715 N Meadow Ln	N Meadow Ln	90.6									
067	737 N Meadow Ln	N Meadow Ln	32.0									
067	1 S Meadow Ln	Regent St	26.7									
067	1 S Meadow Ln	S Meadow Ln		64.0					10		8	+10' curb
067	1 S Meadow Ln	S Meadow Ln	26.7									
067	18 S Meadow Ln	S Meadow Ln	26.7									
067	2 S Meadow Ln	S Meadow Ln		100.0					20		16	2 ramps together, +20' curb
067	21 S Meadow Ln	S Meadow Ln	32.0									
067	22 S Meadow Ln	S Meadow Ln	106.6						ļ			
067	50 S Meadow Ln	S Meadow Ln		24.0	<u> </u>				10		8	+10' curb
067	54 S Meadow Ln	S Meadow Ln	26.7				ļ		-			
067	201 N Midvale Blvd	N Midvale Blvd	53.3			<u> </u>			ļ			Firestation
067	201 N Midvale Blvd	N Midvale Blvd		58.6								7"@dw, Firestation
067	213 N Midvale Blvd	N Midvale Blvd	111.9									
067	219 N Midvale Blvd	N Midvale Blvd		32.0				<u> </u>				@dw, asphalt dw
067	301 N Midvale Blvd 313 N Midvale Blvd	N Midvale Blvd N Midvale Blvd	32.0 58.6						· · · ·			
067			85.3						-			
067	321 N Midvale Blvd 401 N Midvale Blvd	N Midvale Blvd N Midvale Blvd	65.3	85.3				<u> </u>				@dw
067	409 N Midvale Blvd	N Midvale Blvd	58.6	03.3	h							
067	403 N Midvale Blvd	N Midvale Blvd	80.0									replace smaller piece
067	413 N Midvale Blvd	N Midvale Blvd	117.3							<u> </u>		
067	413 N Midvale Blvd	Heather Crest	32.0									
067	505 N Midvale Blvd	N Midvale Blvd	26.7		1							
067	517 N Midvale Blvd	N Midvale Blvd	32.0		1		1					
067	601 N Midvale Blvd	N Midvale Blvd	32.0		1		1	·		1		
067	701 N Midvale Blvd	N Midvale Blvd	66.0		1					l I		public walkway between Midvale & N Meadow
067	713 N Midvale Blvd	N Midvale Blvd		16.0								7"@dw, @pl 717, 1 stone total
067	717 N Midvale Blvd	N Midvale Blvd		16.0								7"@dw, @pl 713, 1 stone total
067	729 N Midvale Blvd	N Midvale Blvd	32.0									
067	1 S Midvale Blvd	S Midvale Blvd		49.0							8	
067	1 S Midvale Blvd	S Midvale Blvd		64.0						1	8	san. MH within

							5 Sidewalk ontract #863					Les
dage dage ^{to} gener	1.1.1.1.141.14点重要量	Soft Manager of Control of Contro	ger Beschille	a Princesta	the contraction		Remove				f fail an contract	·推动意义,亦不能,成为"不能的"这是我的推动中部分的在行时的中的情况。如此
Ward	Address	Frontage	Remove & Replace 5" Sidewalk (SF)	Remove & Replace 7" Sidewalk (SF)	5" New Sidewalk (SF)	7" New Sidewalk (SF)	Concrete SW & Drive (SF)	Bus Pads (SF)	Remove & Replace C&G (LF)	Adj. MH (EA)	Detectable Warning Field (SF)	Comments
067	1 S Midvale Blvd	Regent St						100.0				(05-05) S side of Regent St, E of S Midvale Blvd. Bus pad only (approx. 10'x10').
067	202 S Midvale Blvd	S Midvale Blvd						80.0				(05-02) W side of S Midvale Blvd, S of Hillcrest Dr. Bus pad only (approx. 8'x10'). District 11 Situs Address.
067	203 S Midvale Blvd	S Midvale Blvd	26.7		·····							Rodgers Park Greenway frontage between 205 and 201 S Midvale
067	203 S Midvale Blvd	S Owen Dr	26.7									Rodgers Park Greenway frontage between 210 and 214 S Owen
067	209 S Midvale Blvd	S Midvale Blvd	80.0									at driveway
067	221 S Midvale Blvd	S Midvale Blvd	106.6									at driveway
067	225 S Midvale Blvd	S Midvale Blvd	26.7									
067	309 S Midvale Blvd	S Midvale Blvd	26.7									section abuts manhole
067	41 S Midvale Blvd	S Midvale Blvd	26.7								1	
067	45 S Midvale Blvd	S Midvale Blvd	26.7		-							@dw
	57 S Midvale Blvd	S Midvale Blvd	53.3			· · · · · ·						
· · · · ·	6 S Midvale Blvd	S Midvale Blvd	55.5					80.0				(05-04) W side of S Midvale Blvd, S of Regent St. Bus pad only (approx. 8'x10'). District 11 Situs Address.
067	3802 Mineral Point Rd	Mineral Point Rd	26.7			[1			í	1	
067	3802 Mineral Point Rd	Mineral Point Rd		110.0							8	ramp
067	3802 Mineral Point Rd	Glenway St		58.6								7" at commercial driveway
067	3822 Mineral Point Rd	Larkin St	60.0									terrace section
067	3822 Mineral Point Rd	Larkin St		48.0	<u> </u>						8	ramp
067	3822 Mineral Point Rd	Larkin St	26.7									
067	3910 Mineral Point Rd	Larkin St	26.7									Bethany Church
067	3910 Mineral Point Rd	Mineral Point Rd		60.0							8	ramp
067	3910 Mineral Point Rd	Mineral Point Rd	26.7									Bethany Church
067	3926 Mineral Point Rd	Mineral Point Rd	26.7									
067	3926 Mineral Point Rd	Mineral Point Rd		30.0							8	ramp across from Toepfer int
067	3926 Mineral Point Rd	Mineral Point Rd	30.0								Ĩ	terrace concrete next to ramp
067	4020 Mineral Point Rd	Westmorland Blvd		32.0								Police Station, 7" at commercial driveway
067	4020 Mineral Point Rd	Mineral Point Rd	26.7									Police Station
067	4020 Mineral Point Rd	Mineral Point Rd		32.0								Police Station, 7" at commercial driveway
067	4102 Mineral Point Rd	Westmorland Blvd	26.7									
067	4102 Mineral Point Rd	Mineral Point Rd	26.7									utility manhole in section
067	4106 Mineral Point Rd	Mineral Point Rd	26.7									
067	4106 Mineral Point Rd	Mineral Point Rd	26.7									at driveway
067	4126 Mineral Point Rd	Mineral Point Rd	26.7									
067	4130 Mineral Point Rd	Mineral Point Rd	64.0									at PL 4134, 5sq total
067	4134 Mineral Point Rd	Mineral Point Rd	90.6									at PL 4130, 5sq total
067	4202 Mineral Point Rd	Mineral Point Rd	53.3									
067	201 N Owen Dr	Regent St						80.0				(05-06) N side of Regent St, E of N Owen Dr. Bus pad only (approx. 8'x10').
067	202 N Owen Dr	Regent St	53.3									@dw
067	222 N Owen Dr	N Owen Dr	32.0									
067	222 N Owen Dr	N Owen Dr	26.7		L							
	226 N Owen Dr	N Owen Dr	32.0			ļ					 	@dw, asphalt dw
067	226 N Owen Dr	N Owen Dr	111.9									
	230 N Owen Dr	N Owen Dr	58.6		<u> </u>							
	301 N Owen Dr	N Owen Dr	32.0								<u> </u>	
067	301 N Owen Dr	N Owen Dr	58.6									
067	310 N Owen Dr	N Owen Dr	74.6			L	I		L		L	@dw, @pl 314, 5 stones total

	<u>, 10 10 10 10 10 10 10 10 10 10 10 10 10 </u>					District	5 Sidewalk	Repairs				
						c	ontract #863	2				
Ward	Address	Frontage	Remove & Replace 5"	Remove & Replace 7"	5" New Sidewalk	7" New Sidewalk	Remove Concrete SW &	Bus Pads	Remove & Replace	Adj. MH	Detectable Warning	Comments
			Sidewalk (SF)	Sidewalk (SF)	(SF)	(SF)	Drive (SF)	(SF)	C&G (LF)	(EA)	Field (SF)	
067	314 N Owen Dr	N Owen Dr	74.6			and an internet	· Dive (SF)	ik na na ka was		olden dette "		@pl 310, 5 stones total
067	405 N Owen Dr	N Owen Dr	32.0									
067	413 N Owen Dr	N Owen Dr	32.0	· · · · ·								
067	505 N Owen Dr	N Owen Dr	32.0									
067	509 N Owen Dr	N Owen Dr	58.6	······								
067	513 N Owen Dr	N Owen Dr	32.0									
067	1 S Owen Dr	Regent St	26.7									
067	1 S Owen Dr	S Owen Dr		56.0			h	<u> </u>	20		8	+20' curb
067	102 S Owen Dr	S Owen Dr	26.7							<u> </u>		at driveway
067	102 S Owen Dr	S Owen Dr	32.0								F	by stairs
067	106 S Owen Dr	S Owen Dr	10.7							1		at PL 110, 1sg total
067	110 S Owen Dr	S Owen Dr	26.7				1					at PL 106, 1sq total
067	122 S Owen Dr	S Owen Dr	53.3									
067	122 S Owen Dr	S Owen Dr	26.7									at driveway
067	14 S Owen Dr	S Owen Dr	26.7		†				<u> </u>			
067	15 S Owen Dr	S Owen Dr	26.7									@dw
067	2 S Owen Dr	Regent St						80.0				(05-07) S side of Regent St, W of S Owen Dr. Bus pad only (approx. 8'x10').
067	205 S Owen Dr	Hillcrest Dr	53.3									······································
067	209 S Owen Dr	S Owen Dr	26.7					<u> </u>			1	
067	21 S Owen Dr	S Owen Dr	26.7									
067	21 S Owen Dr	S Owen Dr	26.7									
067	218 S Owen Dr	S Owen Dr	58.6									
067	241 S Owen Dr	S Owen Dr	26.7									
067	241 S Owen Dr	S Owen Dr	26.7								1	
067	26 S Owen Dr	S Owen Dr	53.3									
067	30 S Owen Dr	S Owen Dr	26.7									
067	30 S Owen Dr	S Owen Dr	26.7									
067	302 S Owen Dr	S Owen Dr	26.7									at driveway
067	305 S Owen Dr	S Owen Dr	26.7									
067	312 S Owen Dr	S Owen Dr	26.7									at driveway
067	314 S Owen Dr	S Owen Dr	26.7									at driveway
067	317 S Owen Dr	S Owen Dr	26.7									at driveway
067	318 S Owen Dr	S Owen Dr	32.0									NA replaced during most recent reconstruction
067	329 S Owen Dr	S Owen Dr	26.7									
067	330 S Owen Dr	S Owen Dr		42.0							8	ramp
067	333 S Owen Dr	Mineral Point Rd	80.0									remove/replace existing bus pad
067	34 S Owen Dr	S Owen Dr	26.7							L	ļ	
067	38 S Owen Dr	S Owen Dr	26.7							<u> </u>	ļ	
067	38 S Owen Dr	S Owen Dr	26.7							ļ		
067	43 S Owen Dr	S Owen Dr	26.7					<u> </u>				
067	5 S Owen Dr	S Owen Dr	80.0	<u> </u>			ļ		ļ		ļ	
067	5 S Owen Dr	S Owen Dr	26.7							<u> </u>	l	
067	4321 Regent St	S Hillside Ter	26.7		ļ							@dw
067	4321 Regent St	Regent St	53.3				 					
067	4328 Regent St	N Meadow Ln	58.6									
067	4328 Regent St	Regent St	53.3									L
067	4328 Regent St	N Meadow Ln	85.3									
067	337 E Sunset Ct	Mineral Point Rd	26.7		I		I	L	l			L

					-		t 5 Sidewalk I ontract #863	-				
Ward	Address	Frontage	Remove & Replace 5" Sidewalk (SF)	Remove & Replace 7" Sidewalk (SF)	Sidewalk	7" New Sidewalk (SF)	Remove Concrete SW & Drive (SF)	Bus Pads (SF)	Remove & Replace C&G (LF)	Adj. MH (EA)	Detectable Warning Field (SF)	Comments
067	4129 N Sunset Ct	E Sunset Ct	26.7									public cut thru path between 302 and 236 E Sunset Ct
067	4129 N Sunset Ct	W Sunset Ct	26.7								1	public cut thru path between 301 and 237 W Sunset Ct
067	3313 University Ave	Hill St		170.6								7"@dw
067	3313 University Ave	Hill St	26.7									
067	3313 University Ave	Hill St		32.0					1		8	
067	3313 University Ave	University Ave	66.0									terrace sections, utility MH in section
067	3313 University Ave	University Ave	117.3									west of drive
067	3313 University Ave	University Ave	32.0									parking lot frontage
067	3313 University Ave	University Ave	85.3									Whole Foods, west of parking lot, cul da sac frontage
067	3313 University Ave	University Ave	18.0					<u>_</u>				Whole Foods, west of parking lot, cul da sac frontage, terrace sections
067	3401 University Ave	N Blackhawk Ave	26.7									Kwik Trip
067	3401 University Ave	University Ave	32.0									Kwik Trip, east of drive on University
067	3401 University Ave	University Ave	33.0									Kwik Trip, terrace sections
067	3401 University Ave	University Ave		85.3								7"@dw
067	3401 University Ave	Eugenia Ave	32.0									Kwik Trip, cul da sac frontage
067	3505 University Ave	University Ave	58.6									Genins Auto Care
067	3515 University Ave	University Ave		149.2								7"@dw, Starbucks/ Curry Box, 1x25 asphalt patch
067	3525 University Ave	University Ave		175.9								7"@dw, 2x30 asphalt patch, 7 stone run
067	3525 University Ave	University Ave	32.0									next to dw, 7 stone run
067	3609 University Ave	N Midvale Blvd	20.0									by ramp
067	3609 University Ave	University Ave	14.0									US Bank, terrace section
067	213 Westmorland Blvd	Westmorland Blvd	32.0			ļ						@dw
067	219 Westmorland Blvd	Westmorland Blvd	26.7			1				L		@dw
067	220 Westmorland Blvd	Westmorland Blvd	26.7									
067	302 Westmorland Blvd	Westmorland Blvd	106.6							 		public cut thru path between 302 and 236
067	302 Westmorland Blvd	Westmorland Blvd	26.7							<u> </u>		public cut thru path between 302 and 236
067	318 Westmorland Blvd	Westmorland Blvd	117.3				I			1		

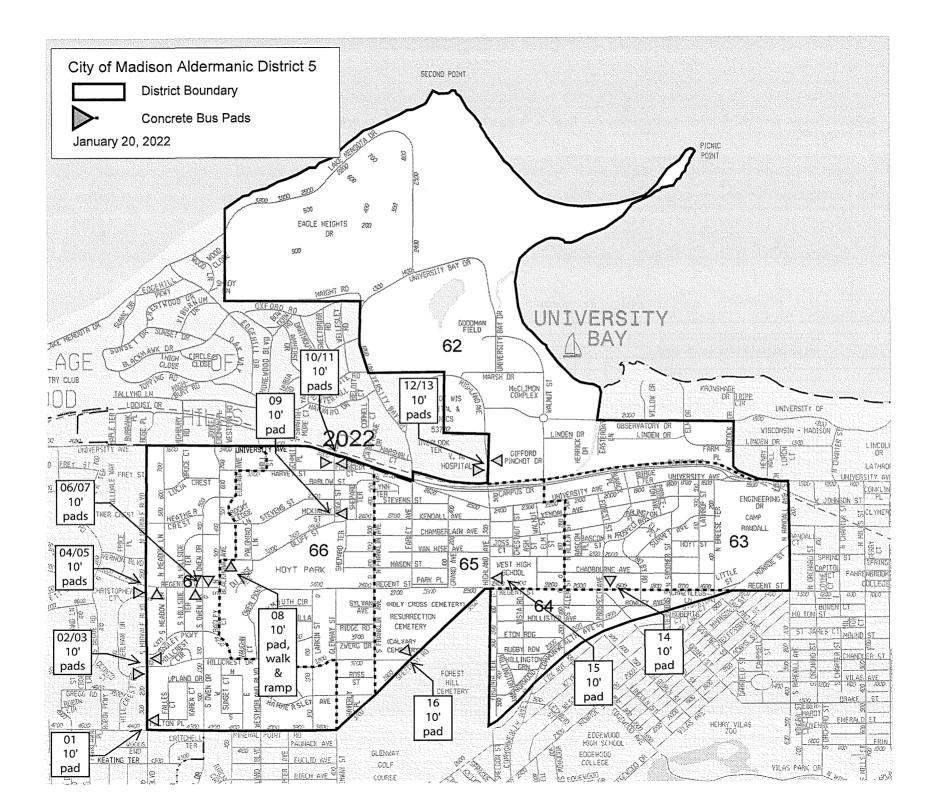
.

8...

14

65483.4 9260.1 271.5 35.0 28.0 1450.0 432.0 2.0 848.0

.



				Metro Bus Pad Improvemen Contract #8632					
					Bus Pads	Sidewalk	7" Sidewalk	R&R C&G	
Map	Stop ID	Situs Address	Frontage	Location	(SF)	(SF)	(SF)	(LF)	Comments
05-01	NEW	4351 Felton Pl	S Midvale Blvd	E side of S Midvale Blvd, N of Mineral Point Rd	80				Bus pad only
05-02	NEW	202 S Midvale Blvd	S Midvale Blvd	W side of S Midvale Blvd, S of Hillcrest Dr	80				Bus pad only
05-03	NEW	4353 Bagley Pkwy	S Midvale Blvd	E side of S Midvale Blvd, S of Bagley Pkwy	80	1. A. A. A. A. A. A. A. A. A. A. A. A. A.			Bus pad only
05-04	NEW	6 S Midvale Blvd	S Midvale Blvd	W side of S Midvale Blvd, S of Regent St	80				Bus pad only
05-05	NEW	1 S Midvale Blvd	Regent St	S side of Regent St, E of S Midvale Blvd	100				Bus pad only
05-06	2762	201 N Owen Dr	Regent St	N side of Regent St, E of N Owen Dr	80				Bus pad only
05-07	2693	2 S Owen Dr	Regent St	S side of Regent St, W of S Owen Dr	80				Bus pad only
05-08	2775	225 N Blackhawk Ave	Bluff St	S side of Bluff St, E of N Blackhawk Ave	100	250	35	15	Bus pad, walkway, ramp
05-09	NEW	401 Ridge St	Ridge St	E side of Ridge St, N of Kendall Ave	120				Bus pad only
05-10	NEW	710 Ridge St	Ridge St	W side of Ridge St, S of University Ave	80				Bus pad only
05-11	NEW	2875 University Ave	Ridge St	E side of Ridge St, S of University Ave	80				Bus pad only
05-12	NEW	2500 Overlook Terr	Highland Ave	W side of Highland Ave, S of VA Hospital signal	30				Bus pad only
05-13	NEW	1 Gifford Pinchot Dr	Highland Ave	E side of Highland Ave, N of VA Hospital signal	30				Bus pad only
05-14	2700	1 N Prospect Ave	Regent St	N side of Regent St, E of N Prospect Ave	70				Bus pad only
05-15	NEW	2436 Regent St	Highland Ave	E side of Highland Ave, N of Regent St	80			_	Bus pad only
05-16	2496	2 Speedway Rd	Speedway Rd	N side of Speedway Rd, E of Hillcrest Dr	30				Bus pad only
					1200	250	35	15	

ŧ.

					ALDERMANIC	DIST	5 TRE	E SITES	- NRC	: & BE	ND LIST
Ward	Street #	Dir.	Street Name	Туре	Frontage	NRC	Bend	# Panels	SW Width	SW Length	Comments
63	117	N	Allen	St			Bend	2	5.3	10	CFT
63	111	N	Allen	St		NRC		2	5.3	10	CFT
63	2136		Van Hise	Ave	N. Allen St	NRC		5	5.3	26	1st tree on N Allen St
63	1612		Regent	St		NRC		2	5.3	11	CFT
63	1822	-	Chadbourne	Ave			Bend	3	5.3	16	CFT
63	46	N	Breese	Ter		NRC		4	5.3	22	CFT
63	7		Lathrop	St		NRC		5	5.3	27	LFT not centered in terrace
63	144	N	Breese	Ter		NRC		5	5.3	26	CFT w/ lean
63	1707		Summit	Ave	Lathrop St	NRC		4	5.3		RFT
63	138		Lathrop	St			Dand	3	5.3	15	CFT
63	29	N	Spooner	St			Bend Bend	<u>5</u>	5.3	8	LFT pl@1727 Van Hise
63	122		Spooner	St		NRC	Dena	4	5.3	22	CFT
63	11		Allen	St		NRC		6	5.3	30	CFT
63	401		Chamberlain	Ave		NRC		2	5	10	CFT
63	413		Chamberlain	Ave		NRC		3	5	15	CFT
63	402		Paunack	Pl	University Ave		Bend	7	5.3	35	1st on University Ave
63	1900		University	Ave		NRC		2	5.3	10	CFT
63	1711		Kendall	Ave			Bend	2	5.3	10	CFT
63	201		Lathrop	St			Bend	3	5.3	15	CFT
63	2014		Chamberlain	Ave		NRC		2	5.3	10	CFT at intersection
63	2002		Chamberlain	Ave			Bend	3	5.3	15	RFT

					ALDERMANIC	DIST.	5 TRE	E SITES	- NRC	& BE	ND LIST
Ward	Street #	Dir.	Street Name	Туре	Frontage	NRC	Bend	# Panels	SW Width	SW Length	Comments
63	210	N	Breese	Ter			Bend	2	5.3	10	CFT
63	306	N	Breese	Ter		NRC		6	5.3	30	CFT
63	310	N	Breese	Ter		NRC		4	5.3	20	CFT
63	207	N	Spooner	St		NRC		3	5.3	15	RFT
63	207	N	Spooner	St		NRC		3	5.3	15	CFT
63	211	N	Spooner	St		NRC		4	5.3	20	CFT
63	211	N	Prospect	Ave			Bend	2	5.3	10	CFT
63	177		Prospect	Ave		NRC		3	5.3	15	2nd tree on Spooner
63	1930		Regent	St		NRC		2	5.3	11	RFT
63	2011		Chadbourne	Ave		NRC		5	5.3	26	RFT
63	2121		Chadbourne	Ave		NRC		2	5.3	11	tree at back of walk may be public? RFT behind sidewalk
63	130	N	Prospect	Ave	Forest St	NRC		3	5.3	16	on Forest St behind sidewalk, Tree within right of way
63	2010		Van Hise	Ave			Bend	2	5.3	11	RFT
63	115		Ely	PI		NRC		1.7	5.3	9	pl@113 Ely, puplic tree at back of walk RFT behind sidewalk
63	120		Ely	PI			Bend	8	5.3	42	steep terrace RFT
63	120		Ely	PI			Bend	2	5.3	11	steep terrace CFT
63	2021		Van Hise	Ave			Bend	2	5.3	11	LFT not centered in terrace
63	1403		University	Ave			Bend	2	5.3	10	at island by Lorch St on University Ave
64	2236		Commonwealth	Ave			Bend	1	5.3	5	RFT
64	2241		Norwood	PI		NRC		1.2	5.3	7	pl@2437 Norwood PI LFT tree not centered in terrace
64	2505		Norwood	PI		NRC		4	5.3	21	LFT not centered in terrace
64	2515		Norwood	PI		NRC		4	5.3	21	CFT

8...

-

47

τ¥.

	ALDERMANIC DIST. 5 TREE SITES - NRC & BEND LIST											
Ward	Street #	Dir.	Street Name	Туре	Frontage	NRC	Bend	# Panels	SW Width	SW Length	Comments	
64	514		Virginia	Ter			Bend	1	5.3	5	CFT	
64	426		Hillington	Way		NRC		1	5.3	5	CFT	
64	2311		Rugby	Row			Bend	5	5.3	27	CFT	
64	2331		Eton Ridge				Bend	2	5.3	11	2nd tree on Virginia Terrace	
64	111		Virginia	Ter			Bend	5	5.3	26	RFT	
64	111		Virginia	Ter			Bend	2	5.3	11	LFT not centered in terrace	
64	2321		Rowley	Ave			Bend	2	5.3	11	pl@2313 Rowley Ave LFT	
64	2330		Rowley	Ave		NRC		3	5.3	16		
64	2330		Rowley	Ave		NRC		1	4	4	Terrace walkway	
64	2305		Regent	St		NRC		6	5.3	32	also apron replacement CFT	
64	2301		Regent	St		NRC		2	5.3	12	CFT	
64	202		Virginia	Ter			Bend	2	5.3	11	CFT	
64	2221		Rowley	Ave		NRC		6	5.3	32	CFT	
64	2263		Regent	St		NRC		4	5.3	21	CFT	
64	2242		Rowley	Ave		NRC		2	5.3	11	CFT	
64	2120		Rowley	Ave		NRC		2	5.3	10	CFT tree not centered in terrace	
64	2100		Rowley	Ave	S Prospect Ave	NRC		5	5.3	26	2nd tree on S Prospect	
64	2103		<u>Commonwealth</u>	Ave		NRC		3	5.3	15	LFT not centered in terrace	
64	2107		Commonwealth	Ave		NRC		2	5.3		CFT	
64	2128		Commonwealth	Ave		NRC		8	5.3	42	LFT not centered in terrace	
64	2124		Commonwealth	Ave	Hollister Ave	NRC		3	5.3	18	pl@2120 Commonwealth Ave LFT, 4 stones total	
64	209	S	Allen	St		NRC		2	5.3	10	CFT w/lean	

	ALDERMANIC DIST. 5 TREE SITES - NRC & BEND LIST											
Ward	Street #	Dir.	Street Name	Туре	Frontage	NRC	Bend	# Panels	SW Width	SW Length	Comments	
64	1924		Commonwealth	Ave		NRC		6	5.3	31	LFT w/lean	
64	1921		Commonwealth	Ave			Bend	2	5.3	11		
64	1901		Commonwealth	Ave	bike path	NRC		3	6	19	along bike path towards pedestrian bridge 35ft off of Commonwealth Ave	
64	1731		Regent	St	S Spooner St	NRC		5	5.3	27	1st tree on S Spooner, pl@ 9 S Spooner St, 9 stones total	
64	1617		Regent	St		NRC		5	5.3	23	CFT	
64	1913		Regent	St		NRC		3	5.3	16	CFT	
64	1924		Rowley	Ave			Bend	3	5.3	17	pl@1918 Rowley Ave	
65	2730		Lynn	Ter		NRC		4	5.3	20	CFT	
65	2726		Lynn	Ter		NRC		2	5.3	10	RFT	
65	2722		Lynn	Ter		NRC		4	5.3	20	LFT	
65	2722		Lynn	Ter		NRC		2	5.3	10	RFT	
65	501	N	Franklin	Ave		NRC		4	5.3	20	CFT	
65	3610		Speedway	Rd	Hillcrest Dr	NRC		4	5.3	20	7th tree on Hillcrest from Franklin @ Cress Funeral Home	
65	3610		Speedway	Rd	Hillcrest Dr		Bend	5	5.3	25	5th tree on Hillcrest from Franklin @ Cress Funeral Home	
65	3610		Speedway	Rd	Hillcrest Dr		Bend	7	5.3	35	4th tree on Hillcrest from Franklin @ Cress Funeral Home	
65	3610		Speedway	Rd	Hillcrest Dr	NRC		4	5.3	20	2th tree on Hillcrest from Franklin @ Cress Funeral Home	
65	3610		Speedway	Rd	Hillcrest Dr	NRC		6	5.3	30	1st tree on Hillcrest from Franklin @ Cress Funeral Home	
65	2624		Speedway	Rd		NRC		3	5.3	15	pl@237 S Franklin Ave	
65	237	S	Franklin	Ave	Speedway Rd	NRC		2	5.3	10	pl@2624 Speedway Rd, 2nd tree on Speedway	
65	117	N	Franklin	Ave		NRC		4	5.3	21	CFT	
65	127	N	Franklin	Ave		NRC		3	5.3	16	CFT	

4

1-

_

а.

	ALDERMANIC DIST. 5 TREE SITES - NRC & BEND LIST											
Ward	Street #	Dir.	Street Name	Туре	Frontage	NRC	Bend	# Panels	SW Width	SW Length	Comments	
65	127	N	Franklin	Ave		NRC		3	5.3	16	RFT	
65	205	N	Franklin	Ave		NRC		3	5.3	15	LFT	
65	2703		Mason	St		NRC		3	5.3	15	CFT tree not centered in terrace	
65	410		Farley	Ave		NRC		2	5.3	10	LFT	
65	2701		Chamberlain	Ave	Farley Ave	NRC		7	5.3	35	2nd tree on Farley Ave	
65	106		Farley	Ave		NRC		3	5.3	15	CFT	
65	10		Farley	Ave		NRC		2	5.3	10	CFT	
65	2653		Chamberlain	Ave	Farley Ave	NRC		2	5.3	10	3rd tree on Farley Ave	
65	2650		Kendall	Ave	Farley Ave	NRC		3	5.3	16	1st tree on Farley Ave	
65	2632		Mason	St		NRC		1	5.3	5	CFT	
65	2548		Van Hise	Ave			Bend	5	5.3	25	CFT	
65	205		Highland	Ave			Bend	2	5.3	10	LFT	
65	212		Highland	Ave		NRC		11	5.3	5	CFT	
65	2420		Kendall	Ave			Bend	2	5.3	10	СҒТ	
65	2209		Kendall	Ave			Bend	2	5.3	10	CFT	
65	2417		Chamberlain	Ave			Bend	3	5.3	15	CFT	
65	2227		Chamberlain	Ave			Bend	2	5.3	10	CFT	
65	2301		Chamberlain	Ave		NRC		5	5.3	26	LFT not centered in terrace	
65	2303		Chamberlain	Ave		NRC		6	5.3	30	LFT not centered in terrace	
65	2303		Chamberlain	Ave		NRC		6	5.3	30	CFT not centered in terrace	
65	2424		University	Ave			Bend	6	5.3	30	Across from Chestnut St intersection	

	ALDERMANIC DIST. 5 TREE SITES - NRC & BEND LIST											
Ward	Street #	Dir.	Street Name	Туре	Frontage	NRC	Bend	# Panels	SW Width	SW Length	Comments	
65	2424		University	Ave			Bend	2	7	10	across from 2405 University Ave	
65	2417		University	Ave		NRC		4	5.3	20	RFT	
65	2202		Van Hise		N. Allen St		Bend	4	5.3	20	1st tree on N Allen St Sidewalk being lifted by a private tree	
65	208	N	Allen	St			Bend	5	5.3	25	CFT	
65	2201		Van Hise	Ave			Bend	4	5.3	20	1st tree on N Allen St	
66	715		Hill	St		NRC		2	3		RFT	
66	715		Hill	St		NRC		5	3	25	RFT	
66	715		Hill	St		NRC		4	5.3	20		
66	715			St		NRC		5	3	25		
66	715		Hill	St		NRC		1	3	5	LFT	
66	305		Eugenia	Ave		NRC		3	5.3	15	CFT	
66	301		Eugenia	Ave		NRC		5	5.3	25	CFT	
66	301		Eugenia	Ave		NRC		1	3	9	CFT Terrace Carrage walk replacement?	
66	406		Palomino	Ln		NRC		2	5.3	10	LFT	
66	301		Palomino	Ln	Bluff St	NRC		1	5.3	5	1st tree on Bluff St w lean	
66	231		DuRose	Ter		NRC		4	5.3	20	CFT Rock wall present	
66	227		DuRose	Ter		NRC		3	5.3	15	CFT w/ lean	
66	223		DuRose	Ter		NRC		0.5	5.3	3	RFT w/ lean pl@219 DuRose Ter	
66	3205		Stevens	St		NRC		4	5.3	20	RFT infront of 3209 Stevens St	
66	3205		Stevens	St	Bluff St	NRC		1	5.3	5	CFT infront of 3206 Bluff St	
66	3205		Stevens	St		NRC		4	5.3	22	Right of Driveway on Bluff St	
66	401		Ridge	St		NRC		1	5.3	5	2nd tree on Bluff St	

1 -

	ALDERMANIC DIST. 5 TREE SITES - NRC & BEND LIST										
Ward	Street #	Dir.	Street Name	Type	Frontage	NRC	Bend	# Panels	SW Width	SW Length	Comments
				<u> </u>		NRC		<u> </u>	5.3		1st tree on Kendall w/ lean
66	318		Franklin	Ave	Kendall Ave			4	5.3		
66	602	N	Franklin	Ave	Shepard Ave	NRC		2	5.3	10	RFT
66	602	N	Franklin	Ave	Shepard Ave	NRC		2	5.3	10	LFT
66	2821		Ridge	Rd		NRC		1	5.3	5	CFT
66	2875		Regent	St	Glenway St	NRC		2	5.3	5	1st tree on Glenway
66	3733		Ross	St		NRC		2	5.3	10	CFT
66	3737		Ross	St		NRC		1	5.3	5	CFT
67	713		Eugenia	Ave		NRC		2	5.3	11	RFT
67	713		Eugenia	Ave		NRC		3	5.3	15	CFT
67	722		Eugenia	Ave		NRC		3	5.3	16	CFT
67	3413		Harvey	St	Eugenia Ave	NRC		5	5.3	25	1st tree on Eugenia Ave
67	3510		Lucia Crest			NRC		4	5.3	22	CFT
67	3514		Lucia Crest			NRC		1.8	5.3	10	RFT at PL 3510, 3sq total
67	3522		Lucia Crest			NRC		2	5.3	11	CFT
67	3553		Lucia Crest				Bend	5	5.3	27	CFT
67	3541		Lucia Crest				Bend	2	5.3	11	CFT
67	3529		Lucia Crest			NRC		2	5.3	11	RFT
67	3521		Lucia Crest				Bend	4	5.3	19	CFT
67	505	N	Meadow	Ln		NRC		4	5.3	21	CFT
67	413	N	Midvale	Blvd		NRC		4	5.3	22	LFT
67	213	N	Midvale	Blvd		[Bend	4	5.3	21	RFT

	ALDERMANIC DIST. 5 TREE SITES - NRC & BEND LIST											
Ward	Street #	Dir.	Street Name	Туре	Frontage	NRC	Bend	# Panels	SW Width	SW Length	Comments	
67	3538		Heather Crest			NRC		2	5.3	12	CFT 4sq total, 2sq at driveway	
67	301	N	Owen	Dr		NRC		2	5.3	11	LFT w/Lean	
67	226	N	Owen	Dr	· · · · · · · · · · · · · · · · · · ·	NRC		4	5.3	21	CFT	
67	206	N	Hillside	Ter			Bend	2	5.3	11	CFT	
67	202		Larkin	St		NRC		3	5.3	15	LFT	
67	4101		Hillcrest	Dr		NRC		2	5.3	10	Behind Sidewalk in right of Way (not a private tree)	
67	318		Westmoreland	Blvd		NRC		4	5.3	20	CFT	
67	218	S	Owen	Dr		NRC		2	5.3	10	RFT Tree off set in terrace	
67	4340		Bagley	Pkwy		NRC		3	5.3	15	RFT	
67	46	s	Hillside	Ter	Bagley Pkwy	NRC		2	5.3	10	1st tree on Bagley Pkwy	
67	38	s	Hillside	Ter		NRC		5	5.3	25	CFT	
67	42	s	Hillside	Ter		NRC		2	5.3	10	RFT	
67	13	s	Hillside	Ter		NRC		4	5.3	20	CFT	
67	5	s	Hillside	Ter		NRC		3	5.3	15	RFT	
67	22	s	Meadow	Ln		NRC		4	5.3	20	CFT	
67	57	s	Midvale	Blvd		NRC		2	5.3	10	LFT	

8

-- <u>F</u>--

z,

SECTION E: BIDDERS ACKNOWLEDGEMENT

ANNUAL CONSTRUCTION & RECONSTRUCTION OF CONCRETE SIDEWALK & INCIDENTAL CONCRETE CURB & GUTTER WORK ORDERED (DISTRICT 5) BY THE COMMON COUNCIL CONTRACT NO. 8632

Bidder must state a Unit Price and Total Bid for each item. The Total Bid for each item must be the product of quantity, by Unit Price. The Grand Total must be the sum of the Total Bids for the various items. In case of multiplication errors or addition errors, the Grand Total with corrected multiplication and/or addition shall determine the Grand Total bid for each contract. The Unit Price and Total Bid must be entered numerically in the spaces provided. All words and numbers shall be written in ink.

1. The undersigned having familiarized himself/herself with the Contract documents, including Advertisement for Bids, Instructions to Bidders, Form of Proposal, City of Madison Standard Specifications for Public Works Construction - 2022 Edition thereto, Form of Agreement, Form of Bond, and Addenda issued and attached to the plans and specifications on file in the office of the City Engineer, hereby proposes to provide and furnish all the labor, materials, tools, and expendable equipment necessary to perform and complete in a workmanlike manner the specified construction on this project for the City of Madison; all in accordance with the plans and specifications as prepared by the City Engineer, including Addenda Nos. through to the Contract, at the prices for said work as contained in this proposal. (Electronic bids

submittals shall acknowledge addendum under Section E and shall not acknowledge here) If awarded the Contract, we will initiate action within seven (7) days after notification or in 2. accordance with the date specified in the contract to begin work and will proceed with diligence to bring the project to full completion within the number of work days allowed in the Contract or by the calendar date stated in the Contract.


- The undersigned Bidder or Contractor certifies that he/she is not a party to any contract. 3. combination in form of trust or otherwise, or conspiracy in restraint of trade or commerce or any other violation of the anti-trust laws of the State of Wisconsin or of the United States, with respect to this bid or contract or otherwise.
- I hereby certify that I have met the Bid Bond Requirements as specified in Section 102.5. 4. (IF BID BOND IS USED, IT SHALL BE SUBMITTED ON THE FORMS PROVIDED BY THE CITY. FAILURE TO DO SO MAY RESULT IN REJECTION OF THE BID).
- certify that 5. herebv that all statements herein are made on behalf of Dep duray (name of corporation, partnership, or person submitting bid) a corporation organized and existing under the laws of the State of WT Individual tradius as northorphin concluting of

a parmership consisting or		, all inuividual	uauny as
	; of the City of		State
of	; that I have examined a	nd carefully prepared this	Proposal,
from the plane and specifications	and have checked the sai	ma in datail hafora cubr	nitting this

from the plans and specifications and have checked the same in detail before submitting this Proposal; that I have fully authority to make such statements and submit this Proposal in (its, their) behalf; and that the said statements are true and correct.

TITLE, IF ANY

Sworn and subscribed to before me this 3 day of march



ALLACIA (Notary Public or other officer authorized to administer oaths) My Commission Expires 01 - 06 - 23

Bidders shall not add any conditions or qualifying statements to this Proposal.

22

Contract 8632 - Speedway Sand & Gravel, Inc.

Section F: Best Value Contracting (BVC)

This section is a required document for the bid to be considered complete. There are two methods for completing the Best Value Contracting (BVC) form. Method one: The form can be filled out online and submitted to this site to be included with your electronic bid. Method two: The form can be downloaded from the site and submitted by hand to the City of Madison.

Method of Submittal for BVC (click in box below to choose) * I will submit Bid Express fillable online form (BVC).

Best Value Contracting

1. The Contractor shall indicate the non-apprenticeable trades used on this contract.

2. Madison General Ordinance (M.G.O.), 33.07(7), does provide for some exemptions from the active apprentice requirement. Apprenticeable trades are those trades considered apprenticeable by the State of Wisconsin. Please check applicable box if you are seeking an exemption.

Contractor has a total skilled workforce of four or less individuals in all apprenticeable trades combined.

■ No available trade training program; The Contractor has been rejected by the only available trade training program, or there is no trade training program within 90 miles.

Contractor is not using an apprentice due to having a journey worker on layoff status, provided the journey worker was employed by the contractor in the past six months.

First time contractor on City of Madison Public Works contract requests a onetime exemption but intends to comply on all future contracts and is taking steps typical of a "good faith" effort.

Contractor has been in business less than one year.

Contractor doesn't have enough journeyman trade workers to qualify for a trade training program in that respective trade.

An exemption is granted in accordance with a time period of a "Documented Depression" as defined by the State of Wisconsin.

3. The Contractor shall indicate on the following section which apprenticeable trades are to be used on this contract. Compliance with active apprenticeship, to the extent required by M.G.O. 33.07(7), shall be satisfied by documentation from an applicable trade training body; an apprenticeship contract with the Wisconsin Department of Workforce Development or a similar agency in another state; or the U.S Department of Labor. This documentation is required prior to the Contractor beginning work on the project site.

The Contractor has reviewed the list and shall not use any apprenticeable trades on this project.

LIST APPRENTICABLE TRADES (check all that apply to your work to be performed on this contract)

- BRICKLAYER
- CARPENTER
- CEMENT MASON / CONCRETE FINISHER
- CEMENT MASON (HEAVY HIGHWAY)
- CONSTRUCTION CRAFT LABORER
- DATA COMMUNICATION INSTALLER
- ELECTRICIAN

ENVIRONMENTAL SYSTEMS TECHNICIAN / HVAC SERVICE TECH/HVAC INSTALL /

SERVICE

- 🗖 GLAZIER
- HEAVY EQUIPMENT OPERATOR / OPERATING ENGINEER
- INSULATION WORKER (HEAT and FROST)
- □ IRON WORKER
- ☐ IRON WORKER (ASSEMBLER, METAL BLDGS)
- □ PAINTER and DECORATOR
- □ PLASTERER
- PLUMBER
- RESIDENTIAL ELECTRICIAN
- ROOFER and WATER PROOFER
- SHEET METAL WORKER
- SPRINKLER FITTER
- **STEAMFITTER**
- **STEAMFITTER (REFRIGERATION)**
- □ STEAMFITTER (SERVICE)
- TAPER and FINISHER
- TELECOMMUNICATIONS (VOICE, DATA and VIDEO) INSTALLER-TECHNICIAN
- TILE SETTER

ANNUAL CONSTRUCTION & RECONSTRUCTION OF CONCRETE SIDEWALK & INCIDENTAL CONCRETE CURB & GUTTER WORK ORDERED (DISTRICT 5) BY THE COMMON COUNCIL CONTRACT NO. 8632

Small Business Enterprise Compliance Report

This information may be submitted electronically through Bid Express or submitted with bid in sealed envelope.

Cover Sheet

Prime Bidder Information	
Company: Speedway Sand & Gravel	
Address: 8500 Greenway Blvd. Suite 202 Mid	dleton WI 53562
Telephone Number:608-836-1071	Fax Number:608-836-7485
Contact Person/Title: Katie Lichtie, Project M	anager
Prime Bidder Certification	
, Dutin Bitter	_, of
SpledWay Sind & Graul Company	Title certify that the information
contained in this SBE Compliance Report is true and c	prrect to the best of my knowledge and belief.

tness gnature

dder's Signature

Date

ANNUAL CONSTRUCTION & RECONSTRUCTION OF CONCRETE SIDEWALK & INCIDENTAL CONCRETE CURB & GUTTER WORK ORDERED (DISTRICT 5) BY THE COMMON COUNCIL CONTRACT NO. 8632

Small Business Enterprise Compliance Report

Summary Sheet

SBE Subcontractors Who Are NOT Suppliers

Name(s) of SBEs Utilized	Type of Work	% of Total Bid Amount
		%%
		%
		%
		%
		· %
		%
	,	%
	an an an an an an ann ann ann ann ann a	%
	WARNING, ANN ANN TANANG MANAGAMANA ANN ANN ANN ANN ANN ANN ANN ANN AN	%
	an de an de Marine de La Carla de La Carla de La Carla de La Carla de La Carla de La Carla de La Carla de La Ca La Carla de La Carla de La Carla de La Carla de La Carla de La Carla de La Carla de La Carla de La Carla de La C	%
		%
	99994977 8 9999999999999999999999999999999999	%
		%
Subtotal SBE who are NOT suppliers:	nn an an an an an ann an ann an ann an a	Ø%
SBE Subcontractors Who Are Suppliers		
Name(s) of SBEs Utilized	Type of Work	% of Total Bid Amount
	: 	%
		%
		%
	: 	%
		%
		%
Subtotal Contractors who are suppliers:	% × 0.6 =	% (discounted to 60%)
Total Percentage of SBE Utilization:	<u>\$</u> %.	

ANNUAL CONSTRUCTION & RECONSTRUCTION OF CONCRETE SIDEWALK & INCIDENTAL CONCRETE CURB & GUTTER WORK ORDERED (DISTRICT 5) BY THE COMMON COUNCIL

-

CONTRACT NO. 8632 DATE: 3/3/2022

	Speedway Sand & Gravel, Inc.		
Item	Quantity	Price	Extension
Section B: Proposal Page			
10802 - ROOT CUTTING - SIDEWALK - L.F.	1600.00	\$0.01	\$16.00
20101 - EXCAVATION CUT - C.Y.	20.00	\$20.00	\$400.00
20218 - CRUSHED STONE - TON	25.00	\$13.00	\$325.00
20221 - TOPSOIL - S.Y.	105.00	\$5.00	\$525.00
20302 - SAWCUT CONCRETE FULL DEPTH - L.F.	50.00	\$4.00	\$200.00
20303 - SAWCUT ASPHALT PAVEMENT - L.F.	25.00	\$2.00	\$50.00
20323 - REMOVE CONCRETE SIDEWALK & DRIVE - S.F.	100.00	\$2.00	\$200.00
20401 - CLEARING - I.D.	10.00	\$10.00	\$100.00
20406 - GRUBBING - I.D.	10.00	\$10.00	\$100.00
20501 - ADJUST SEWER ACCESS STRUCTURE - EACH	2.00	\$500.00	\$1,000.00
20502 - ADJUST CATCH BASIN - EACH	1.00	\$350.00	\$350.00
20701 - TERRACE SEEDING - S.Y.	105.00	\$4.00	\$420.00
21061 - EROSION MATTING, CLASS I, URBAN TYPE A - S.Y.	105.00	\$4.00	\$420.00
30101 - #4 EPOXY COATED PAVEMENT TIE - EACH	10.00	\$15.00	\$150.00
30301 - 5 INCH CONCRETE SIDEWALK - S.F.	350.00	\$11.11	\$3,888.50
30302 - 7 INCH CONCRETE SIDEWALK & DRIVE - S.F.	200.00	\$11.88	\$2,376.00
30330 - PROFILE SAWCUT - L.F.	20.00	\$15.00	\$300.00
30340 - CURB RAMP DETECTABLE WARNING FIELDS - S.F.	928.00	\$10.00	\$9,280.00
30342 - TREE GRATE 4'X8' (INCLUDING FRAME) - EACH	3.00	\$4,000.00	\$12,000.00
30501 - REMOVE AND REPLACE 5 INCH CONCRETE SIDEWALK -			
SIDEWALK REPLACEMENT PROGRAM - S.F.	67150.00	\$20.56	\$1,380,604.00
30502 - REMOVE AND REPLACE 7 INCH CONCRETE SIDEWALK &			
DRIVE- SIDEWALK REPLACEMENT PROGRAM - S.F.	10000.00	\$21.33	\$213,300.00
30503 - REMOVE AND REPLACE CONCRETE STEPS - SIDEWALK			
REPLACEMENT PROGRAM - S.F.	25.00	\$40.00	\$1,000.00
30504 - REMOVE EXISTING ASPHALT SIDEWALK & DRIVEWAY -			
SIDEWALK REPLACEMENT PROGRAM - S.F.	100.00	\$0.50	\$50.00
30505 - REMOVE AND REPLACE CONCRETE CURB & GUTTER -			
SIDEWALK REPLACEMENT PROGRAM - L.F.	550.00	\$48.29	\$26,559.50
30506 - RESET BRICK PAVERS - SIDEWALK REPLACEMENT			
PROGRAM - S.F.	265.00	\$10.00	\$2,650.00
40202 - HMA PAVEMENT 4 LT 58-28 S - SY	105.00	\$50.00	\$5,250.00
40364 - ADJUST INLET CASTING, TYPE "H" - RESURFACING - EACH	1.00	\$400.00	\$400.00
90001 - HES CONCRETE, REMOVE AND REPLACE 7 INCH			
CONCRETE SIDEWALK - SIDEWALK REPLACEMENT PROGRAM -			
S.F.	100.00	\$22.54	\$2,254.00
90002 - BUS PAD - S.F.	1600.00	\$20.13	\$32,208.00
29 Items	Totals		\$1,696,376.00



Department of Public Works **Engineering Division** Robert F. Phillips, P.E., City Engineer

City-County Building, Room 115 210 Martin Luther King, Jr. Boulevard Madison, Wisconsin 53703 Phone: (608) 266-4751 Fax: (608) 264-9275 engineering@cityofmadison.com www.cityofmadison.com/engineering

Deputy City Engineer Gregory T. Fries, P.E.

Deputy Division Manager Kathleen M. Cryan

Principal Engineer 2 Christopher J. Petykowski, P.E. John S. Fahrney, P.E.

Principal Engineer 1 Christina M. Bachmann, P.E. Mark D. Moder, P.E. Janet Schmidt, P.E. James M. Wolfe, P.E.

BIENNIAL BID BOND

Speedway Sand & Gravel, Inc.

(a corporation of the State of <u>Wisconsin</u> (individual), (partnership), (hereinafter referred to as the "Principal") and Fidelity and Deposit Company of Maryland

a corporation of the State of <u>Maryland</u> (hereinafter referred to as the "Surety") and licensed to do business in the State of Wisconsin, are held and firmly bound unto the City of Madison, Wisconsin (hereinafter referred to as the "City"), in the sum equal to the individual proposal guaranty amounts of the total bid or bids of the Principal herein accepted by the City, for the payment of which the Principal and the Surety hereby jointly and severally bind ourselves, our heirs, executors, administrators, successors and assigns.

The condition of this obligation is that the Principal has submitted to the City certain bids for projects from the time period of February 1, 2022 through January 31, 2024

If the Principal is awarded the contract(s) by the City and, within the time and manner required by law after the prescribed forms are presented for its signature, the Principal enters into (a) written contract(s) in accordance with the bid(s), and files with the City its bond(s) guaranteeing faithful performance and payment for all labor and materials, as required by law, or if the City rejects all bids for the work described, then this obligation shall be null and void; otherwise, it shall remain in full force and effect.

In the event the Principal shall fail to execute and deliver the contract(s) or the performance and payment bond(s), all within the time specified or any extension thereof, the Principal and Surety agree jointly and severally to pay to the City within ten (10) calendar days of written demand a total equal to the sum of the individual proposal guaranty amounts of the total bid(s) as liquidated damages.

The Surety, for value received, hereby agrees that the obligations of it and its bond shall be in no way impaired or affected by any extension of time within which the City may accept a bid, and the Surety does hereby waive notice of any such extension.

This bond may be terminated by the Surety upon giving thirty (30) days written notice to the City of its intent to terminate this bond and to be released and discharged therefrom, but such termination shall not operate to relieve or discharge the Surety from any liability already accrued or which shall accrue before tlle expiration of such thirty (30) day period.

Facilities & Sustainability Bryan Cooper, Principal Architect Mapping Section Manager Eric T. Pederson, P.S. Financial Manager

Steven B. Danner-Rivers

IN WITNESS WHEREOF, the Principal and the Surety have hereunto set their hands and seals, and such of them as are corporations have caused their corporate seals to be hereto affixed and these presents to be signed by their proper officers, on the day and year set forth below.

PRINCIPAL

By

21015,2021 Speedway Sand & Gravel, Inc. COMPANY NAME AFFIX SEAL SIGNATURE AND TITLE p sec. 01 SURETY **Fidelity and Deposit Company of Maryland** December 15, 2021 COMPANY NAME AFFIX SEAL DATE

This certifies that I have been duly licensed as an agent for the Surety in Wisconsin under National Provider No. 6966174 for the year 2020 and appointed as attorney in fact with authority to execute this bid bond, which power of attorney has not been revoked.

December 15, 2021 DATE

TITLE

Nicole Stillings, Attorney-in-Fact

1600 Aspen Commons, Suite 990 ADDRESS

Middleton, WI 53562 CITY, STATE AND ZIP CODE

608-242-2551 TELEPHONE NUMBER

Note to Surety and Principal: Any bid submitted which this bond guarantees may be rejected if the Power of Attorney form showing that the Agent of Surety is currently authorized to execute bonds on behalf of Surety is not attached to this bond.

10/25/2019-BiennialBidBond2019.doc

ZURICH AMERICAN INSURANCE COMPANY COLONIAL AMERICAN CASUALTY AND SURETY COMPANY FIDELITY AND DEPOSIT COMPANY OF MARYLAND POWER OF ATTORNEY

KNOW ALL MEN BY THESE PRESENTS: That the ZURICH AMERICAN INSURANCE COMPANY, a corporation of the State of New York, the COLONIAL AMERICAN CASUALTY AND SURETY COMPANY, a corporation of the State of Illinois, and the FIDELITY AND DEPOSIT COMPANY OF MARYLAND a corporation of the State of Illinois (herein collectively called the "Companies"), by **Robert D. Murray, Vice President**, in pursuance of authority granted by Article V, Section 8, of the By-Laws of said Companies, which are set forth on the reverse side hereof and are hereby certified to be in full force and effect on the date hereof, do hereby nominate, constitute, and appoint **R. W. FRANK, Brian J. OESTREICH, Melinda C. BLODGETT, Nathan WEAVER, Joshua R. LOFTIS, R.C. BOWMAN, Ted JORGENSEN, Nicole STILLINGS and C. WHITE, of Minneapolis, Minnesota**, its true and lawful agent and Attorney-in-Fact, to make, execute, seal and deliver, for, and on its behalf as surety, and as its act and deed: **any and all bonds and undertakings**, and the execution of such bonds or undertakings in pursuance of these presents, shall be as binding upon said Companies, as fully and amply, to all intents and purposes, as if they had been duly executed and acknowledged by the regularly elected officers of the ZURICH AMERICAN INSURANCE COMPANY at its office in New York, New York., the regularly elected officers of the FIDELITY AND SURETY COMPANY at its office in Owings Mills, Maryland., and the regularly elected officers of the FIDELITY AND DEPOSIT COMPANY OF MARYLAND at its office in Owings Mills, Maryland., in their own proper persons.

The said Vice President does hereby certify that the extract set forth on the reverse side hereof is a true copy of Article V, Section 8, of the By-Laws of said Companies, and is now in force.

IN WITNESS WHEREOF, the said Vice-President has hereunto subscribed his/her names and affixed the Corporate Seals of the said ZURICH AMERICAN INSURANCE COMPANY, COLONIAL AMERICAN CASUALTY AND SURETY COMPANY, and FIDELITY AND DEPOSIT COMPANY OF MARYLAND, this 18th day of November, A.D. 2021.

SULAY SFAL ATTEST: innin

ZURICH AMERICAN INSURANCE COMPANY COLONIAL AMERICAN CASUALTY AND SURETY COMPANY FIDELITY AND DEPOSIT COMPANY OF MARYLAND

By: Robert D. Murray Vice President

ann & Brown

By: Dawn E. Brown Secretary

State of Maryland County of Baltimore

On this 18th day of November, A.D. 2021, before the subscriber, a Notary Public of the State of Maryland, duly commissioned and qualified, Robert D. Murray, Vice President and Dawn E. Brown, Secretary of the Companies, to me personally known to be the individuals and officers described in and who executed the preceding instrument, and acknowledged the execution of same, and being by me duly sworn, deposeth and saith, that he/she is the said officer of the Company aforesaid, and that the seals affixed to the preceding instrument are the Corporate Seals of said Companies, and that the said Corporate Seals and the signature as such officer were duly affixed and subscribed to the said instrument by the authority and direction of the said Corporations.

IN TESTIMONY WHEREOF, I have hereunto set my hand and affixed my Official Seal the day and year first above written.



Constance a. Durn

Constance A. Dunn, Notary Public My Commission Expires: July 9, 2023

Authenticity of this bond can be confirmed at bondvalidator.zurichna.com or 410-559-8790

EXTRACT FROM BY-LAWS OF THE COMPANIES

"Article V, Section 8, <u>Attorneys-in-Fact</u>. The Chief Executive Officer, the President, or any Executive Vice President or Vice President may, by written instrument under the attested corporate seal, appoint attorneys-in-fact with authority to execute bonds, policies, recognizances, stipulations, undertakings, or other like instruments on behalf of the Company, and may authorize any officer or any such attorney-in-fact to affix the corporate seal thereto; and may with or without cause modify of revoke any such appointment or authority at any time."

CERTIFICATE

I, the undersigned, Vice President of the ZURICH AMERICAN INSURANCE COMPANY, the COLONIAL AMERICAN CASUALTY AND SURETY COMPANY, and the FIDELITY AND DEPOSIT COMPANY OF MARYLAND, do hereby certify that the foregoing Power of Attorney is still in full force and effect on the date of this certificate; and I do further certify that Article V, Section 8, of the By-Laws of the Companies is still in force.

This Power of Attorney and Certificate may be signed by facsimile under and by authority of the following resolution of the Board of Directors of the ZURICH AMERICAN INSURANCE COMPANY at a meeting duly called and held on the 15th day of December 1998.

RESOLVED: "That the signature of the President or a Vice President and the attesting signature of a Secretary or an Assistant Secretary and the Seal of the Company may be affixed by facsimile on any Power of Attorney...Any such Power or any certificate thereof bearing such facsimile signature and seal shall be valid and binding on the Company."

This Power of Attorney and Certificate may be signed by facsimile under and by authority of the following resolution of the Board of Directors of the COLONIAL AMERICAN CASUALTY AND SURETY COMPANY at a meeting duly called and held on the 5th day of May, 1994, and the following resolution of the Board of Directors of the FIDELITY AND DEPOSIT COMPANY OF MARYLAND at a meeting duly called and held on the 10th day of May, 1990.

RESOLVED: "That the facsimile or mechanically reproduced seal of the company and facsimile or mechanically reproduced signature of any Vice-President, Secretary, or Assistant Secretary of the Company, whether made heretofore or hereafter, wherever appearing upon a certified copy of any power of attorney issued by the Company, shall be valid and binding upon the Company with the same force and effect as though manually affixed.

IN TESTIMONY WHEREOF, I have hereunto subscribed my name and affixed the corporate seals of the said Companies, this **15th** _______ day of _______ **December** _______. **2021**.



Bv:

Mary Jean Pethick Vice President

TO REPORT A CLAIM WITH REGARD TO A SURETY BOND, PLEASE SUBMIT A COMPLETE DESCRIPTION OF THE CLAIM INCLUDING THE PRINCIPAL ON THE BOND, THE BOND NUMBER, AND YOUR CONTACT INFORMATION TO:

Zurich Surety Claims 1299 Zurich Way Schaumburg, IL 60196-1056 <u>www.reportsfclaims@zurichna.com</u> 800-626-4577

CERTIFICATE OF BIENNIAL BID BOND

TIME PERIOD-VALID (FROM/TO)

February 1, 2022 - January 31, 2024

NAME OF SURETY

Fidelity and Deposit Company of Maryland

NAME OF CONTRACTOR

Speedway Sand & Gravel, Inc.

CERTIFICATE HOLDER

City of Madison, Wisconsin

This is to certify that a biennial bid bond issued by the above-named Surety is currently on file with the City of Madison.

This certificate is issued as a matter of information and conveys no rights upon the certificate holder and does not amend, extend or alter the coverage of the biennial bid bond.

Cancellation: Should the above policy be cancelled before the expiration date, the issuing Surety will give thirty (30) days written notice to the certificate holder indicated above.

SIGNATURE OF AUTHORIZED CONTRACTOR REPRESENTATIVE February 1, 2022

DATE

SECTION H: AGREEMENT

THIS AGREEMENT made this <u>367th</u> day of <u>Manuf</u> in the year Two Thousand and Twenty-Two between <u>SPEEDWAY SAND & GRAVEL, INC.</u> hereinafter called the Contractor, and the City of Madison, Wisconsin, hereinafter called the City.

WHEREAS, the Common Council of the said City of Madison under the provisions of a resolution adopted **MARCH 29, 2022**, and by virtue of authority vested in the said Council, has awarded to the Contractor the work of performing certain construction.

NOW, THEREFORE, the Contractor and the City, for the consideration hereinafter named, agree as follows:

1. Scope of Work. The Contractor shall, perform the construction, execution and completion of the following listed complete work or improvement in full compliance with the Plans, Specifications, Standard Specifications, Supplemental Specifications, Special Provisions and contract; perform all items of work covered or stipulated in the proposal; perform all altered or extra work; and shall furnish, unless otherwise provided in the contract, all materials, implements, machinery, equipment, tools, supplies, transportation, and labor necessary to the prosecution and completion of the work or improvements:

ANNUAL CONSTRUCTION & RECONSTRUCTION OF CONCRETE SIDEWALK & INCIDENTAL CONCRETE CURB & GUTTER WORK ORDERED (DISTRICT 5) BY THE COMMON COUNCIL CONTRACT NO. 8632

- 2. **Completion Date/Contract Time.** Construction work must begin within seven (7) calendar days after the date appearing on mailed written notice to do so shall have been sent to the Contractor and shall be carried on at a rate so as to secure full completion <u>SEE SPECIAL PROVISIONS</u>, the rate of progress and the time of completion being essential conditions of this Agreement.
- 3. Contract Price. The City shall pay to the Contractor at the times, in the manner and on the conditions set forth in said specifications, the sum of <u>ONE MILLION SIX HUNDRED NINETY-SIX</u> <u>THOUSAND THREE HUNDRED SEVENTY-SIX AND NO/100</u> (\$1,696,376.00) Dollars being the amount bid by such Contractor and which was awarded to him/her as provided by law.
- 4. Affirmative Action. In the performance of the services under this Agreement the Contractor agrees not to discriminate against any employee or applicant because of race, religion, marital status, age, color, sex, disability, national origin or ancestry, income level or source of income, arrest record or conviction record, less than honorable discharge, physical appearance, sexual orientation, gender identity, political beliefs, or student status. The Contractor further agrees not to discriminate against any subcontractor or person who offers to subcontract on this contract because of race, religion, color, age, disability, sex, sexual orientation, gender identity or national origin.

The Contractor agrees that within thirty (30) days after the effective date of this agreement, the Contractor will provide to the City Affirmative Action Division certain workforce utilization statistics, using a form to be furnished by the City.

If the contract is still in effect, or if the City enters into a new agreement with the Contractor, within one year after the date on which the form was required to be provided, the Contractor will provide updated workforce information using a second form, also to be furnished by the City. The second form will be submitted to the City Affirmative Action Division no later than one year after the date on which the first form was required to be provided. The Contractor further agrees that, for at least twelve (12) months after the effective date of this contract, it will notify the City Affirmative Action Division of each of its job openings at facilities in Dane County for which applicants not already employees of the Contractor are to be considered. The notice will include a job description, classification, qualifications and application procedures and deadlines. The Contractor agrees to interview and consider candidates referred by the Affirmative Action Division if the candidate meets the minimum qualification standards established by the Contractor, and if the referral is timely. A referral is timely if it is received by the Contractor on or before the date started in the notice.

Articles of Agreement Article I

The Contractor shall take affirmative action in accordance with the provisions of this contract to insure that applicants are employed, and that employees are treated during employment without regard to race, religion, color, age, marital status, disability, sex, sexual orientation, gender identity or national original and that the employer shall provide harassment free work environment for the realization of the potential of each employee. Such action shall include, but not be limited to, the following: employment, upgrading, demotion or transfer, recruitment or recruitment advertising, layoff or termination, rates of pay or other forms of compensation and selection for training including apprenticeship insofar as it is within the control of the Contractor. The Contractor agrees to post in conspicuous places available to employees and applicants notices to be provided by the City setting out the provisions of the nondiscrimination clauses in this contract.

Article II

The Contractor shall in all solicitations or advertisements for employees placed by or on behalf of the Contractors state that all qualified or qualifiable applicants will be employed without regard to race, religion, color, age, marital status, disability, sex, sexual orientation, gender identity or national origin.

Article III

The Contractor shall send to each labor union or representative of workers with which it has a collective bargaining agreement or other contract or understanding a notice to be provided by the City advising the labor union or worker's representative of the Contractor's equal employment opportunity and affirmative action commitments. Such notices shall be posted in conspicuous places available to employees and applicants for employment.

Article V

The Contractor agrees that it will comply with all provisions of the Affirmative Action Ordinance of the City of Madison, including the contract compliance requirements. The Contractor agrees to submit the model affirmative action plan for public works contractors in a form approved by the Affirmative Action Division Manager.

Article VI

The Contractor will maintain records as required by Section 39.02(9)(f) of the Madison General Ordinances and will provide the City Affirmative Action Division with access to such records and to persons who have relevant and necessary information, as provided in Section 39.02(9)(f). The City agrees to keep all such records confidential, except to the extent that public inspection is required by law.

Article VII

In the event of the Contractor's or subcontractor's failure to comply with the Equal Employment Opportunity and Affirmative Action Provisions of this contract or Section 39.03 and 39.02 of the Madison General Ordinances, it is agreed that the City at its option may do any or all of the following:

- 1. Cancel, terminate or suspend this Contract in whole or in part.
- 2. Declare the Contractor ineligible for further City contracts until the Affirmative Action requirements are met.
- 3. Recover on behalf of the City from the prime Contractor 0.5 percent of the contract award price for each week that such party fails or refuses to comply, in the nature of liquidated damages, but not to exceed a total of five percent (5%) of the contract price, or ten thousand dollars (\$10,000), whichever is less. Under public works contracts, if a subcontractor is in noncompliance, the City may recover liquidated damages from the prime Contractor in the manner described above. The preceding sentence shall not be construed to prohibit a prime Contractor from recovering the amount of such damage from the non-complying subcontractor.

Article VIII

The Contractor shall include the above provisions of this contract in every subcontract so that such provisions will be binding upon each subcontractor. The Contractor shall take such action with respect to any subcontractor as necessary to enforce such provisions, including sanctions provided for noncompliance.

Article IX

The Contractor shall allow the maximum feasible opportunity to small business enterprises to compete for any subcontracts entered into pursuant to this contract. (In federally funded contracts the terms "DBE, MBE and WBE" shall be substituted for the term "small business" in this Article.)

5. Substance Abuse Prevention Program Required. Prior to commencing work on the Contract, the Contractor, and any Subcontractor, shall have in place a written program for the prevention of substance abuse among its employees as required under Wis. Stat. Sec. 103.503.

6. **Contractor Hiring Practices.**

Ban the Box - Arrest and Criminal Background Checks. (Sec. 39.08, MGO)

This provision applies to all prime contractors on contracts entered into on or after January 1, 2016, and all subcontractors who are required to meet prequalification requirements under MGO 33.07(7)(I), MGO as of the first time they seek or renew pre-qualification status on or after January 1, 2016. The City will monitor compliance of subcontractors through the pre-qualification process.

a. **Definitions.** For purposes of this section, "Arrest and Conviction Record" includes, but is not limited to, information indicating that a person has been questioned, apprehended, taken into custody or detention, held for investigation, arrested, charged with, indicted or tried for any felony, misdemeanor or other offense pursuant to any law enforcement or military authority.

"Conviction record" includes, but is not limited to, information indicating that a person has been convicted of a felony, misdemeanor or other offense, placed on probation, fined, imprisoned or paroled pursuant to any law enforcement or military authority.

"Background Check" means the process of checking an applicant's arrest and conviction record, through any means.

- b. Requirements. For the duration of this Contract, the Contractor shall:
 - 1. Remove from all job application forms any questions, check boxes, or other inquiries regarding an applicant's arrest and conviction record, as defined herein.
 - 2. Refrain from asking an applicant in any manner about their arrest or conviction record until after conditional offer of employment is made to the applicant in question.
 - 3. Refrain from conducting a formal or informal background check or making any other inquiry using any privately or publicly available means of obtaining the arrest or conviction record of an applicant until after a conditional offer of employment is made to the applicant in question.
 - 4. Make information about this ordinance available to applicants and existing employees, and post notices in prominent locations at the workplace with information about the ordinance and complaint procedure using language provided by the City.
 - 5. Comply with all other provisions of Sec. 39.08, MGO.
- c. **Exemptions:** This section shall not apply when:
 - 1. Hiring for a position where certain convictions or violations are a bar to employment in that position under applicable law, or
 - 2. Hiring a position for which information about criminal or arrest record, or a background check is required by law to be performed at a time or in a manner that would otherwise be prohibited by this ordinance, including a licensed trade or profession where the licensing authority explicitly authorizes or requires the inquiry in question.

To be exempt, Contractor has the burden of demonstrating that there is an applicable law or regulation that requires the hiring practice in question, if so, the contractor is exempt from all of the requirements of this ordinance for the position(s) in question.

ANNUAL CONSTRUCTION & RECONSTRUCTION OF CONCRETE SIDEWALK & INCIDENTAL CONCRETE CURB & GUTTER WORK ORDERED (DISTRICT 5) BY THE COMMON COUNCIL **CONTRACT NO. 8632**

IN WITNESS WHEREOF, the Contractor has hereunto set his/her hand and seal and the City has caused this contract to be sealed with its corporate seal and to be executed by its Mayor and City Clerk on the dates written below.

Countersigned:

Diale	3/30/22
Witness	Date
Down Office	3/30/22

Witness

CITY OF MADISON, WISCONSIN

Provisions have been made to pay the liability that will accrue under this contract.

Finance Directo Witness 2022 Λ Date Vitness

Date City Attd Date Mavor onac Date City Clerk

3/30/22 Date

3/30/22

Date

2 Date

SPEEDWAY SAND & GRAVEL, INC.

Company Name

VPresident

Secretary

Approved as to form:

Bond No. 9354842

SECTION I: PAYMENT AND PERFORMANCE BOND

LET ALL KNOW BY THESE DOCUMENTS PRESENTED, that we <u>SPEEDWAY SAND & GRAVEL, INC.</u> as principal, and <u>Fidelity and Deposit Company of Maryland</u> Company of <u>Schaumburg, IL</u> as surety, are held and firmly bound unto the City of Madison, Wisconsin, in the sum of <u>ONE MILLION SIX HUNDRED NINETY-SIX THOUSAND THREE</u> <u>HUNDRED SEVENTY-SIX AND NO/100</u> (\$1,696,376.00) Dollars, lawful money of the United States, for the payment of which sum to the City of Madison, we hereby bind ourselves and our respective executors and administrators firmly by these presents.

The condition of this Bond is such that if the above bounden shall on his/her part fully and faithfully perform all of the terms of the Contract entered into between him/herself and the City of Madison for the construction of:

ANNUAL CONSTRUCTION & RECONSTRUCTION OF CONCRETE SIDEWALK & INCIDENTAL CONCRETE CURB & GUTTER WORK ORDERED (DISTRICT 5) BY THE COMMON COUNCIL CONTRACT NO. 8632

in Madison, Wisconsin, and shall pay all claims for labor performed and material furnished in the prosecution of said work, and save the City harmless from all claims for damages because of negligence in the prosecution of said work, and shall save harmless the said City from all claims for compensation (under Chapter 102, Wisconsin Statutes) of employees and employees of subcontractor, then this Bond is to be void, otherwise of full force, virtue and effect.

Signed and sealed this 30th March, 2022 day of Countersigned: SPEEDWAY SAND & GRAVEL, INC. Company Name (Principal) Seal NA President Secretary Fidelity and Deposit Company of Maryland Approved as to form: Suretv Seal Salary Employee Commission rel Bv City Attorney Nicole Stillings

This certifies that I have been duly licensed as an agent for the above company in Wisconsin under National Producer Number <u>6966174</u> for the year <u>2022</u>, and appointed as attorney-in-fact with authority to execute this payment and performance bond which power of attorney has not been revoked.

March 30, 2022

Date

Agent Signature

ZURICH AMERICAN INSURANCE COMPANY COLONIAL AMERICAN CASUALTY AND SURETY COMPANY FIDELITY AND DEPOSIT COMPANY OF MARYLAND POWER OF ATTORNEY

KNOW ALL MEN BY THESE PRESENTS: That the ZURICH AMERICAN INSURANCE COMPANY, a corporation of the State of New York, the COLONIAL AMERICAN CASUALTY AND SURETY COMPANY, a corporation of the State of Illinois, and the FIDELITY AND DEPOSIT COMPANY OF MARYLAND a corporation of the State of Illinois (herein collectively called the "Companies"), by **Robert D. Murray, Vice President**, in pursuance of authority granted by Article V, Section 8, of the By-Laws of said Companies, which are set forth on the reverse side hereof and are hereby certified to be in full force and effect on the date hereof, do hereby nominate, constitute, and appoint **R. W. FRANK, Brian J. OESTREICH, Melinda C. BLODGETT, Nathan WEAVER, Joshua R. LOFTIS, R.C. BOWMAN, Ted JORGENSEN, Nicole STILLINGS and C. WHITE, of Minneapolis, Minnesota, its true and lawful agent and Attorney-in-Fact, to make, execute, seal and deliver, for, and on its behalf as surety, and as its act and deed: any and all bonds and undertakings, and the execution of such bonds or undertakings in pursuance of these presents, shall be as binding upon said Companies, as fully and amply, to all intents and purposes, as if they had been duly executed and acknowledged by the regularly elected officers of the ZURICH AMERICAN INSURANCE COMPANY at its office in New York, New York., the regularly elected officers of the FIDELITY AND DEPOSIT COMPANY OF MARYLAND at its office in Owings Mills, Maryland., in their own proper persons.**

The said Vice President does hereby certify that the extract set forth on the reverse side hereof is a true copy of Article V, Section 8, of the By-Laws of said Companies, and is now in force.

IN WITNESS WHEREOF, the said Vice-President has hereunto subscribed his/her names and affixed the Corporate Seals of the said ZURICH AMERICAN INSURANCE COMPANY, COLONIAL AMERICAN CASUALTY AND SURETY COMPANY, and FIDELITY AND DEPOSIT COMPANY OF MARYLAND, this 18th day of November, A.D. 2021.

sually 10/87 POR 2000 SEAL SEAL SFAL anna, ()/////

مرمین میلیستین میلیستین میلیستین میلیستین ATTEST: ZURICH AMERICAN INSURANCE COMPANY COLONIAL AMERICAN CASUALTY AND SURETY COMPANY FIDELITY AND DEPOSIT COMPANY OF MARYLAND

By: Robert D. Murray Vice President

awn E Show

By: Dawn E. Brown Secretary

1. K. 1.

State of Maryland County of Baltimore

On this 18th day of November, A.D. 2021, before the subscriber, a Notary Public of the State of Maryland, duly commissioned and qualified, **Robert D. Murray**, Vice President and Dawn E. Brown, Secretary of the Companies, to me personally known to be the individuals and officers described in and who executed the preceding instrument, and acknowledged the execution of same, and being by me duly sworn, deposeth and saith, that he/she is the said officer of the Company aforesaid, and that the seals affixed to the preceding instrument are the Corporate Seals of said Companies, and that the said Corporate Seals and the signature as such officer were duly affixed and subscribed to the said instrument by the authority and direction of the said Corporations.

IN TESTIMONY WHEREOF, I have hereunto set my hand and affixed my Official Seal the day and year first above written.



onstance a. Dum

Constance A. Dunn, Notary Public My Commission Expires: July 9, 2023

Authenticity of this bond can be confirmed at bondvalidator.zurichna.com or 410-559-8790

EXTRACT FROM BY-LAWS OF THE COMPANIES

"Article V, Section 8, <u>Attorneys-in-Fact</u>. The Chief Executive Officer, the President, or any Executive Vice President or Vice President may, by written instrument under the attested corporate seal, appoint attorneys-in-fact with authority to execute bonds, policies, recognizances, stipulations, undertakings, or other like instruments on behalf of the Company, and may authorize any officer or any such attorney-in-fact to affix the corporate seal thereto; and may with or without cause modify of revoke any such appointment or authority at any time."

CERTIFICATE

I, the undersigned, Vice President of the ZURICH AMERICAN INSURANCE COMPANY, the COLONIAL AMERICAN CASUALTY AND SURETY COMPANY, and the FIDELITY AND DEPOSIT COMPANY OF MARYLAND, do hereby certify that the foregoing Power of Attorney is still in full force and effect on the date of this certificate; and I do further certify that Article V, Section 8, of the By-Laws of the Companies is still in force.

This Power of Attorney and Certificate may be signed by facsimile under and by authority of the following resolution of the Board of Directors of the ZURICH AMERICAN INSURANCE COMPANY at a meeting duly called and held on the 15th day of December 1998.

RESOLVED: "That the signature of the President or a Vice President and the attesting signature of a Secretary or an Assistant Secretary and the Seal of the Company may be affixed by facsimile on any Power of Attorney...Any such Power or any certificate thereof bearing such facsimile signature and seal shall be valid and binding on the Company."

This Power of Attorney and Certificate may be signed by facsimile under and by authority of the following resolution of the Board of Directors of the COLONIAL AMERICAN CASUALTY AND SURETY COMPANY at a meeting duly called and held on the 5th day of May, 1994, and the following resolution of the Board of Directors of the FIDELITY AND DEPOSIT COMPANY OF MARYLAND at a meeting duly called and held on the 10th day of May, 1990.

RESOLVED: "That the facsimile or mechanically reproduced seal of the company and facsimile or mechanically reproduced signature of any Vice-President, Secretary, or Assistant Secretary of the Company, whether made heretofore or hereafter, wherever appearing upon a certified copy of any power of attorney issued by the Company, shall be valid and binding upon the Company with the same force and effect as though manually affixed.

IN TESTIMONY WHEREOF, I have hereunto subscribed my name and affixed the corporate seals of the said Companies, this <u>30th</u> day of <u>March</u>, <u>2022</u>.



Bν:

Petlick

Mary Jean Pethick Vice President

TO REPORT A CLAIM WITH REGARD TO A SURETY BOND, PLEASE SUBMIT A COMPLETE DESCRIPTION OF THE CLAIM INCLUDING THE PRINCIPAL ON THE BOND, THE BOND NUMBER, AND YOUR CONTACT INFORMATION TO:

Zurich Surety Claims 1299 Zurich Way Schaumburg, IL 60196-1056 www.reportsfclaims@zurichna.com 800-626-4577

Authenticity of this bond can be confirmed at bondvalidator.zurichna.com or 410-559-8790